Dumfries and Galloway Council

LOCAL DEVELOPMENT PLAN 2

East Stewartry Coast National Scenic Area Management Strategy

Planning Guidance - November 2019



This management strategy was first adopted as supplementary planning guidance to the Stewartry Local Plan. That plan was replaced by the Councils first Local Development Plan (LDP) in 2014. The LDP has been reviewed and has been replaced by LDP2 in 2019. As the strategy is considered, by the Council, to remain relevant to the implementation of LDP2 it has been readopted as planning guidance to LDP2.

Policy NE1: National Scenic Areas ties the management strategy to LDP2. The management strategy has been produced to ensure the area continues to justify its designation as a nationally important landscape. It provides an agreed approach to the future of the area, offering better guidance and advice on how to invest resources in a more focused way. The Council will work with Scottish Natural Heritage (SNH) to review and update the content of the strategy during the lifetime of LDP2.

FOREWORD

We are justifiable proud of Scotland's landscapes, and in Dumfries and Galloway we have some of the highest scenic quality, recognised by their designation as National Scenic Areas (NSAs). NSAs represent the very best of Scotland's landscapes, deserving of the special effort and resources that are required to ensure that their fine qualities endure, to be enjoyed by both present and future generations.

Each one of the three NSAs on the Solway Firth has its own distinct and recognisable character, valued by residents and visitors alike. They are a very important resource for Dumfries and Galloway, attracting tourists and providing an attractive setting for business. They contribute hugely to the quality of life in the region.

These are very much dynamic landscapes: the features that we cherish today are to a high degree the product of people's efforts to make a living from the land and sea, both today and for centuries past. But recent years have seen a marked increase in the tempo of change and perhaps not surprisingly in the circumstances, some mistakes have been made.

If we are to ensure that what we value today in these outstanding landscapes is retained for tomorrow, we need a shared vision of their future and a clear idea of the actions required to realise it. This is what this national pilot project set out to do – and we believe this Management Strategy is an important step towards achieving it.

Both of our organisations are committed to pursuing the aspirations set out here. This will take time and resources, but most importantly effort by all who care for the landscapes of Dumfries and Galloway - the communities which live and work in these areas, the individuals and organisations who own and manage the land that we enjoy, the visitors who return to the area seeking quiet enjoyment, and the public bodies whose actions have such an important influence on the landscape we see around us. It is in recognition of the need to work together towards the vision set out for the East Stewartry Coast NSA, that we commend this document to you.

Andrew Campbell

Convenor

Dumfries and Galloway Council

John Thomson

Director – Strategy and Operations West Scottish Natural Heritage





Contents

Foreword

Summary

- WHAT IT'S ALL ABOUT
- 1.1 **National Scenic Areas**
- 1.2 The policy and development plan context
- 1.3 **Pilot Management Strategies**
- Purpose of the project 1.4
- What has happened 1.5
- Structure of this document 1.6
- 2 THE LANDSCAPE OF THE EAST STEWARTRY COAST
- 2.1 Introduction
- 2.2 Landscape Character
- The Landscape Character of the East Stewartry Coast 2.3
- WHAT IS SPECIAL ABOUT THE EAST STEWARTRY COAST 3
- 3.1 Introduction
- Scenic Qualities of the East Stewartry Coast 3.2
- 3.3 Defining the boundary
- 4 THE CHALLENGE
- 4.1 How we are looking after the NSA
- 4.2 What's changing in the NSA?
- 4.3 A Vision for the future
- 5 WHAT CAN BE DONE
- 5.1 Introduction
- 5.2 Agriculture
- 5.3 Woodland and Forestry
- 5.4 Shoreline
- 5.5 **Nature Conservation**
- 5.6 **Cultural Heritage**
- 5.7 Development
- 5.8 Infrastructure
- 5.9 **Recreation and Tourism**
- 6 **MAKING IT HAPPEN**
- 6.1 **Action Plans**
- Implementation 6.2

APPENDICES

Appendix 1	Extract from 'Scotland's Scenic Heritage'
Appendix 2	Boundary
Appendix 3	How we are currently looking after the National Scenic Area
Appendix 4	Sites, areas and monuments identified for their particular interest
Appendix 5	Consultees

SUMMARY

The East Stewartry Coast is recognised nationally and internationally for its outstanding scenery. This Management Strategy has been developed through a consultative process to ensure the area retains its special qualities for many years to come.

The scenic qualities and landscape character are described and a vision for the future of the East Stewartry Coast National Scenic Area is set out. Issues and actions that are bringing about change within this landscape are identified and opportunities to enable this change to conserve, or enhance, its scenic value are offered. A plan of action has been devised that will safeguard the landscape and develop opportunities for its enhancement, and sets out how the Strategy can begin to be implemented.

summary



1 WHAT IT'S ALL ABOUT

1.1 National Scenic Areas

1.1.1 Scotland is renowned for the high quality of its landscapes, a national asset. Some of the very best are in Dumfries and Galloway, attracting visitors to the region and providing the setting for where people live, work and play. These special landscapes are of substantial economic value and of great importance for our quality of life.

Dumfries and Galloway 1.1.2 contains a wide range of different landscapes. The coastline stretches from the tidal flats of the Solway Firth in the east, flats on a scale not found elsewhere in Scotland, to the sea cliffs of the Mull of Galloway, Scotland's most southerly point from where you can look across to Ireland and the Isle of Man. The highest mountains in southern Scotland and Britain's largest Forest Park lie to the north, the landscape divided by river valleys that reach the coast in a series of estuaries, bays, inlets and beaches. The rich pattern of farmland between the hills and coast contains many picturesque small towns and villages, and the remains of stone circles, ruined abbeys and castles provide evidence of the area's rich cultural heritage.

P O



- 1.1.3 The Nith Estuary, Fleet Valley and the East Stewartry Coast are designated as National Scenic Areas (NSAs) due to their outstanding beauty and in order to safeguard them as part of Scotland's national heritage. They are recognised as some of the most scenic places in Britain and are a major asset for Dumfries and Galloway.
- 1.1.4 The Countryside Commission for Scotland, the predecessor of Scottish Natural Heritage (SNH), identified National Scenic Areas as landscapes that were highly valued and needed special care, and in 1980 the Secretary of State established the designation (see Appendix 1. Extract from 'Scotland's Scenic Heritage').
- 1.1.5 There are currently 40 of these outstanding landscapes, the majority located in the mountainous north and west of the country, but with five found in the more managed landscapes of the south and east.
- 1.1.6 The areas are subject to special landscape conservation measures, including enhanced protection through statutory plans and policies. Town and Country Planning controls are extended, with planning consent required for more minor forms of development than elsewhere, and involving consultation with SNH on certain proposals.
- 1.1.7 The National Scenic Area designation is the only Scottish designation that is based solely on the scenic quality of the landscape rather than its nature conservation or cultural value. The quality of the landscape in NSAs is considered equivalent to that recognised by the new National Park designation, and likewise deserving of special care.

1.2 The policy and development plan context

1.2.1 At present NSAs largely seek to influence change through the planning system. Development proposals in the NSAs are currently subject to the following statutory policies and procedures.

- National Planning Policy Guideline 14:
 Natural Heritage (1999) states that NSAs are nationally important for their scenic quality and requires Planning Authorities to take particular care to ensure that new development in, or adjacent to, a NSA does not detract from the quality or character of the landscape. Within NSAs permitted development rights are more limited than elsewhere and the Planning Authority is required to consult SNH on certain categories of development (details are contained in SDD circulars 20/1980 and 9/1987).
- The Dumfries and Galloway Structure Plan, approved by Scottish Ministers in December 1999, indicates the location of the three NSAs in Dumfries and Galloway in the key diagram. Policy E1 – 'National Scenic Areas' - requires the siting and design of development to respect the special nature of the area and that development within, or which would have a significant impact on the NSA, will only be permitted where it can be demonstrated that either "the proposed development will not compromise the area's scenic landscape and character and overall integrity; or that any significant adverse effects on the scenic interest and integrity of the area are clearly outweighed by social or economic benefits of national importance".
- The boundaries of the National Scenic Areas are shown on the Local Plan proposals maps. The Local Plans apply General Policy 41 to the NSAs which states that "the Planning Authority will assess development proposals, within or adjacent to NSAs, using the criteria set out in Structure Plan Policy E1".
- A series of National Planning Policy
 Guidelines dealing with Land For Housing,
 Coastal Planning, Natural Heritage and
 Rural Development and Planning Advice
 Notes in relation to Siting and Design of
 New Housing in the Countryside, Farm and
 Forestry Buildings, Fitting new Development
 into the Countryside, Planning For Natural
 Heritage and Radio Telecommunications.

1.2.2 Some of the changes that can occur within the seascape, agriculture and forestry, which may significantly affect the scenic qualities of the NSA, are outwith statutory planning control. Some changes, however, are subject to consultation, such as applications for woodland and forestry grant schemes.

1.3 Pilot Management Strategies

1.3.1 Following a review of all natural heritage designations in 1997, the Scottish Executive endorsed the need for a national landscape designation. It was generally perceived, however, that the existing NSA designation was ineffective, and



this led to a detailed re-assessment of the designation. SNH produced their National Scenic Area Advice to Government in 1999 following extensive consultation.

The proposals for making the designation more effective include:

- a new legislative basis for NSAs;
- a new duty on local authorities to produce, implement and review NSA Management Strategies;
- a new duty on public bodies to safeguard the interests of the NSA;
- a review of provisions under the Town and Country Planning system;
- broader provisions to influence land management within NSAs; and
- actions to increase awareness and 'ownership' of NSAs.
- 1.3.2 Whilst a formal Government response to the NSA advice was awaited SNH, in partnership with the relevant Councils, piloted the development of Management Strategies in two regions of Scotland Dumfries and Galloway and Highland.

- 1.3.3 The purpose of a Management Strategy is not to fossilise or preserve the area, but to ensure that the area continues to justify its designation as a nationally important landscape. This can be achieved by the identification and management of change in a way that conserves the unique and distinct qualities of the area, whilst maintaining and enhancing it as a place in which to live, work and visit.
- The Management Strategy does not seek to impose onerous additional restrictions on land managers, the principal custodians of this landscape. Economics have played a fundamental role in creating this managed landscape and is the basis for its continuing management. The economic viability of the NSA is essential to its future, however this must be achieved through an approach that conserves the special qualities of the area. An accolade designation such as this provides opportunities, and the NSA can be developed to bring local economic benefit. The strategy identifies how we can target effort and resources, influence existing mechanisms, and seek incentives to enable the unique qualities and character of the landscape to be conserved.
- 1.3.5 All three National Scenic Areas in Dumfries and Galloway the Nith Estuary, the East Stewartry Coast and the Fleet Valley lie on the north shore of the Solway Firth and are focused on the river estuaries and bays contained by surrounding hills. This strategy concerns the East Stewartry Coast National Scenic Area. The Nith Estuary and Fleet Valley National Scenic Areas are discussed in separate documents.

1.4 Purpose of the project

1.4.1 The purpose of the pilot project in Dumfries and Galloway was to initiate and take forward the preparation of a Management Strategy for each of the NSAs in the region. This was achieved through a participatory process that encouraged the involvement of those with an interest in the areas and led to the production of three strategies with accompanying plans of action. A temporary

project officer was appointed to take forward the process. It is the intention that the strategies and their action plans will be reviewed regularly to monitor progress and adapt to changing circumstances. To date the project has:

- raised awareness of the designation and begun to develop a sense of ownership of the area amongst the local community;
- liaised with local communities, landowners, representative groups and agencies that have an interest in the areas;
- enabled those with an interest in the NSAs to contribute to the preparation of the strategies;
- defined the scenic qualities of each NSA through a new method of landscape analysis;
- commented on the validity of the existing NSA boundaries;
- developed a vision for the NSAs taking full account of existing strategies and plans;
- examined the forces that may cause change within each NSA;
- established clear objectives on how this change should be managed;
- identified opportunities for the management and enhancement of the landscape qualities of each NSA;
- proposed a series of actions, potentially delivered by a wide variety of partners;
- provided a framework from which the potential affect of future change on the scenic qualities of the each NSA can be easily recognised;
- contributed to a wider debate on the definition of scenic qualities; and
- prompted a Historic Land-use Assessment to be undertaken with the subsequent publication of a summary report.

1.5 What has happened

1.5.1 A Project Officer was appointed to develop the Management Strategies in December 2000.

Events

- Introductory seminar held in February 2001 at Castle Douglas, with fifty representatives from a wide variety of interest groups and organisations attending (including an MSP,
 - local councillors,
 National Farmers
 Union, Scottish
 Landowners
 Federation, Forestry
 Commission and
 Forest Enterprise,
 Fisheries Board,
 Solway Firth
 Partnership, SEPA,
 Southern Upland
 Partnership and six
 Community Councils).







- Presentations to the Council's Stewartry
 Area Committee and Lower Nithsdale Area
 Committee in February 2001 and February 2002.
- Presentation to the West Areas Board of Scottish Natural Heritage in May 2002.
- Presentations to ten of the Community Councils located within the three NSAs, and to the Lower Nithsdale Federation of Community Councils.
- Presentations to The Murray Usher
 Foundation, Dalbeattie Forest Community
 Partnership and Stewartry Coalition for the
 Disabled.
- A seminar presentation at the Crichton University.



 Sharing of information and views with those involved in the preparation of the Management Strategy for Wester Ross National Scenic Area during a visit to Dumfries and Galloway in June 2002.

Meetings

 An initial meeting for land managers, focusing specifically on broad land management issues across the three National Scenic Areas, was held in September 2001. Land managers from all

three NSAs attended the meeting and raised issues, concerns and opportunities for the designation.



- A second land managers meeting was held in May 2002 to discuss the working papers, discussing in detail the developing agricultural issues and actions.
- Meetings have been held with various organisations and agencies throughout the development of the Strategy.

Public Workshops

 The first round of public workshops were held in September 2001 at Colvend Public Hall, Gatehouse Community Centre, Hutton Hall (Bankend), and New Abbey Village Hall,

and attended by over 100 people.

 At the workshops a series of short discussions



were held to identify what people valued most about the NSAs, and what changes they had noticed in the landscape over the last 20 years or so. Places of local importance and places where problems exist were identified, and ideas and opportunities for the areas were raised.



- Workshops have also been held with staff from SNH, members of the local chapter of the Royal Town Planning Institute, and the Countryside Rangers and Wardens of the region.
- The second round of public workshops were held in March 2002 and 98 people attended the four meetings.
- During the workshops agreement was sought on the scenic values that had been identified for each National Scenic Area, and the proposed vision for the areas. The potential actions in the working papers were prioritised, their timing considered, and possible implementers noted.
 Participants also indicated specific actions that they may wish to help implement.

Questionnaires

- A questionnaire was devised and distributed at public events, sent to Community
 Councils and a variety of organisations. Over 90 completed questionnaires were returned.
- Over Easter 2002, questionnaires targeted at visitors to the area were distributed at locations within and around the National Scenic Areas. Interviews were also undertaken at five locations over the Easter weekend. 110 completed questionnaires were returned, and 56 interviews undertaken. Working Papers
- A working paper for each of the Areas was produced in February 2002, 430 copies were distributed and comments sought during a six week consultation period.

 Comments on the working paper were received from all those attending the second round of workshops, and a further 34 written responses received.

Consultative Draft Management Strategies

- In July 2002 a Draft Management Strategy for each of the Areas was produced and over 550 copies were distributed. Written comments were invited during a 10-week consultation period.
- 48 written responses were received from a variety of individuals, organisations and agencies. All comments were considered and discussed by the project partners and the strategies revised accordingly.

Research

- Site survey and analysis of the landscape of the three NSAs.
- Development of a new approach to landscape analysis to define the scenic qualities of each NSA.
- Historic Land-use Assessment undertaken by The Royal Commission on the Ancient and Historical Monuments of Scotland and Historic Scotland.

Consultation

 A report containing key information gathered during the consultation, including a summary of responses to the Consultative Draft has been compiled.

1.6 Structure of this document

This Management Strategy is divided into five further sections:-

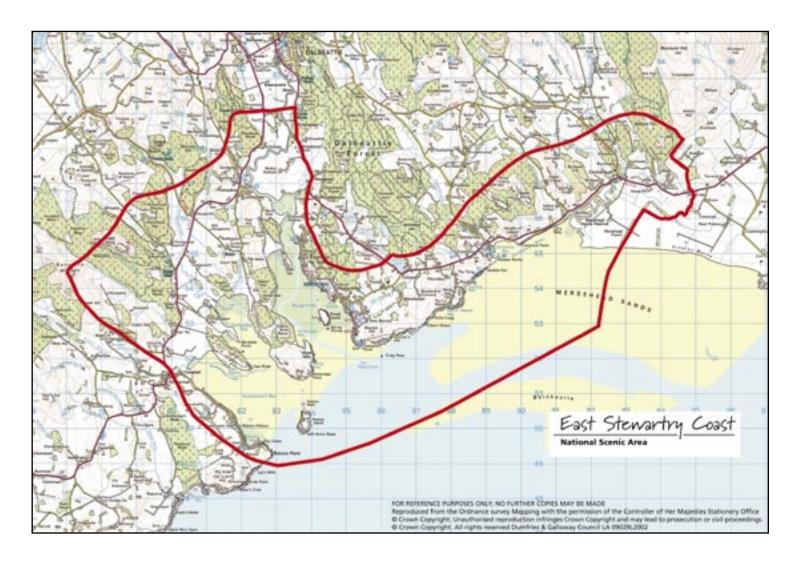
- 2 The landscape of the East Stewartry Coast in which the physical and cultural influences that have shaped this landscape are described.
- 3 What is special about the East Stewartry Coast identifies the scenic qualities of the area and comments on the existing boundary.
- 4 **The challenge** outlines the need for a strategy and sets out the vision for the future.
- 5 What can be done sets out the issues that are causing change in the East Stewartry Coast and identifies opportunities for future management and enhancement.
- 6 Making it happen provides a series of Action Plans and outlines the potential implementation process.



Winner of 'Draw a Special Landscape' competition - Jenny Smith from Crocketford







2 THE LANDSCAPE OF THE EAST STEWARTRY COAST

2.1 Introduction

2.1.1 The East Stewartry National Scenic Area (see Figure 1), was identified by the **Countryside Commission for Scotland** through a systematic comparative process that aimed to identify ".... areas of unsurpassed attractiveness which must be conserved as part of our national heritage" (see Appendix 1 for the original citation from Scotland's Scenic Heritage). The purpose of the NSA designation is to highlight the national importance of the landscape character and scenic qualities of the designated landscape with the intention that special care should be taken to conserve and enhance it.

2.1.2 Landscape character can be identified through an accepted and established technique of analysis and classification, and provides an objective approach to what we can see in the landscape in terms of the landform and land cover. Scenic qualities are more difficult to define as they are based on our reaction to, or feeling about, a particular landscape and our value judgement about how beautiful it is. This section considers the landscape character of the East Stewartry Coast and the following section examines its scenic qualities.



2.2 Landscape Character

- 2.2.1 The Dumfries and Galloway Landscape Assessment (Land Use Consultants, 1998) identifies the distinct patterns and combination of elements that create the different landscape character types within the National Scenic Area (see Figure 2, page 18). Landscape types include estuarine flats (bays and Preston Merse), coastal granite uplands, the narrow wooded Urr Valley, the peninsula and peninsula with gorsey knolls (that lie to the west and east of the bays). This landscape assessment has provided the basis for policies within the Structure Plan and the finalised Nithsdale and Stewartry Local Plans, and informs responses to planning applications.
- 2.2.2 The forces that have shaped the landscape character of the East Stewartry Coast, both physical and cultural, are described in detail below. Physical forces such as geology, soils and climate are outlined, and then the way man has shaped and used the landscape is detailed.

2.3 The Landscape Character of the East Stewartry Coast

Physical influences:

Geology

- 2.3.1 The earliest rocks of the area are sedimentary deposits laid down in deep seas during the Silurian period, around 440 million years ago. These form the layer into which rocks later intruded and on to which rocks were overlain. Greywackes and shales outcrop across the region and are orientated in a band running from north-east to south-west.
- 2.3.2 Large scale earth movements followed and the Silurian sediments were folded and thrust into a mountainous terrain which then experienced significant erosion. Shortly afterwards dramatic intrusions of molten rock cooled to produce the granite mass that extends from Criffel to the Dalbeattie area, and reaches the shore at Auchencairn Bay and partly surrounds Rough Firth. This local grey granite has traditionally been used as building material, as can be seen in the cottages at Rockcliffe.



- 2.3.3 Changes in the climate and the earth crust led to further sedimentary deposits being laid. A band of Carboniferous sediments including limestone beds overlie the southern slopes of the Dalbeattie/Criffel granite, stretching from Mersehead to Kirkbean. The spectacular cliffs east of Castlehill Point form the scarp of the North Solway Fault, marking the junction of the Silurian beds from the later Carboniferous sediments.
- 2.3.4 The evident geology is fundamental to the landscape character and scenic qualities of the NSA, and at Rockcliffe rocks from the three formative geological periods can be seen. To the north of the bay at Port Donnel granite is exposed at the foreshore, while greywacke continues along the shore between the village and Castlehill Point to form the cliffs that stretch to Sandyhills Bay. Areas of limestone occur between Castlehill Point and Gutchers Isle, and Port O'Warren and Portling Bay.

Drift geology

- 2.3.5 Over time natural processes have shaped and changed the rocks. The Silurian sediments are more resistant to erosion than the younger softer sandstones, and along the fault line this has lead to the formation of distinctive rock features known locally as Lot's Wife and the Cows Snout.
- 2.3.6 The Needles Eye at Southwick, part of the Criffel granite mass, has been included within the Upper Solway Flats SSSI due to the veins containing minerals such as uranium, lead, copper, arsenic, and other metals.
- 2.3.7 Successive ice ages have shaped the landscape. During the last main glaciation the area was scoured by ice, originating from the north, that was moving southwards eroding the surface. Once these glaciers started to retreat glacial debris was deposited across the landscape. Boulder clay was laid down over the granite whilst elsewhere the effects of erosion have exposed extensive solid rock outcrops. The coastal fringes were predominantly areas of deposition and glacial deposits remain at the head of Auchencairn and Orchardton Bays.



2.3.8 The melting of the ice sheets caused a rapid rise in water levels and the rebound of the earth's crust, creating major fluctuations between the land and sea levels. This resulted in the formation of raised beaches at Mersehead, around Torr Point and the lower reaches of the River Urr, with areas of alluvium being deposited along the flood plain of the river.

Soils

- 2.3.9 The upper slopes of Screel and the hills to the east have soils derived from greywackes and shales, which are associated with the granite intrusions and subsequent glacial action. Drifts soils have developed on thin, stony frost shattered rock debris producing a rugged terrain with many rocky outcrops. Shallow peaty gley soils occur on the higher summits, the thin acidic soil supporting heather moorland, which combined with other factors makes the land difficult to improve agriculturally, and is used for rough grazing and forestry. On the lower slopes free draining brown forest soils have developed over the stony loamy drifts that provide good quality rough grazing, some of which has been improved.
- 2.3.10 Much of the lower lying land, apart from the flat raised beaches around the rivers and heads of the bays, have soils derived from the underlying granite. Drifts are generally thin, stony, sandy loam, with the outcropping rock forming a major component of the soil pattern. The terrain and outcropping rock make cultivation difficult, and much of the land is used for rough grazing and forestry. Areas of more fertile soils with less rock have been improved and can support stock rearing and dairy farming.
- 2.3.11 Silty loam soils have developed on the estuarine raised beaches formed from deposited silt and clay. Cultivation of soils from clay till is difficult due to persistent wetness, and is therefore suitable primarily for grassland but capable of producing some cereal crops. On the periphery of these beach terraces small pockets of sandy loam occur, the most fertile soil in the NSA, that is capable of producing a moderate range of crops.



2.3.12 At Mersehead gley soils have developed from the fine sandy loams and coarse sands of the former dunes. Despite the low organic matter and high water table these support a narrow range of crops. The fertile alluvial soils on the areas of merse are very valuable as rough grazing land.

Climate

- 2.3.13 The Solway Coast has a generally mild climate and is naturally sheltered from north westerly winds and the full force of Atlantic gales. Winds are predominantly westerly and south westerly, with colder easterly winds experienced particularly in Spring.
- 2.3.14 The warm moist air from the south west influences the rainfall (around 1140mm year) making the region fairly wet, with coastal areas generally being slightly drier than the higher inland areas.
- 2.3.15 Temperatures are characterised as warm, with mild winters and cool summers. A long growing season and low incidence of frost is experienced along the coast. The high surrounding hills are slightly cooler than the rest of the NSA and are also more exposed, as is the coastal strip. The summits of Screel and Bengairn are very exposed, however they provide shelter to the inland areas that experience milder winters. Rough Island and Hestan Island provide localised shelter within the Bays.

Marine environment

2.3.16 The Solway Firth has a large tidal range - around 6.7m in the Rough Firth and Auchencairn Bay- and has two tidal cycles per day. The intertidal area is a complex of largely mobile sand banks separated by winding channels, the outermost flats of Auchencairn and Orchardton Bays are sandy, while the more sheltered inner flats of the Rough Firth are muddy. Within the estuaries the flood and ebb tide are of approximately equal duration, but at Sandyhills the flood tide rises more quickly.



2.3.17 Waters are shallow with temperatures varying over the seasons, being warmest (particularly in the estuaries) in the summer. Waves are generated primarily from within the North Irish Sea, their height and direction dependent on the wind, with wave heights being generally low compared with those on more exposed coasts.

2.3.18 The pattern of water movement within the Solway Firth transports sediment (and sea borne litter/pollutants) eastwards, filling the estuaries with mud and sand. Merse (saltmarsh) lines the intertidal areas within the upper parts of the estuary and the sediment on which it occurs is considered to be of marine rather than river origin. Sediment transport within the NSA

has seen the merse eroding at Auchencairn and accreting at Mersehead. The process of erosion and accretion is also influenced by wave exposure, the position of the river channel and the sediment supply.

2.3.19 The frequent changes to the banks and channels within the Solway means it remains largely uncharted, and the difficulty of navigating in these shallow waters restricts passage to smaller vessels.

Cultural influences:

Cultural heritage

2.3.20 The earliest known archaeology of this area are finds of Bronze Age axes, dated to the 2nd millennium BC, and probably derived from burial cairns like those on the ridge to the south-west of Auchencairn, or on Laggan Hill towards Caulkerbush. There is evidence of a variety of prehistoric settlements in the area. On lower-lying fertile soils are farmsteads surrounded by a single earthen bank, such as those towards Auchenfad. On the hilltops ringing Auchencairn Bay are a number of fortified camps, such as Airds, Almorness, Ramshaw Wood and Moyle Hill, refuges for the farming population and their livestock in times of trouble. On the coast itself promontory settlements, defended by earthen banks on the landward side and by sea cliffs on the others, include those at Castlehill Point and Port o' Warren.





- 2.3.21 The fort at the top of the rocky outcrop at Mote of Mark continued in use into the early medieval period, and excavations have revealed trading contacts with France and the Mediterranean over 1500 years ago. In the medieval period control of the Urr passed upstream to the motte-and-bailey castle at Richorn, with another motte further round the coast at Boreland of Colvend. At Orchardton are the remains of a later 15th century tower house and barmkin, unique in Scotland for its circular tower which may reflect Irish influence in its construction.
- 2.3.22 The benign climatic shift in the medieval period led to agricultural expansion into higher land, in areas which are now used for rough grazing. Extensive remains of these medieval farmsteads, with their attendant corndrying kilns, clearance cairns and field systems, can be seen on the southern and eastern flanks of Laggan Hill, and on Millbank Hill to the east, as well as around Kirkland Hill to the northeast of Rockliffe. Another good example, with remnants of a ruined laird's house, is located on the northern half of Hestan Island, Medieval churches in the area are represented by the fine ruined church and graveyard at Southwick, dedicated to 'Our Lady of Southwick' in the 13th century, and by a site at Kirkennan on the Urr, which only survives as a cropmark, visible on aerial photographs.
- 2.3.23 More recent remains, showing how the landscape resources have been utilised, include sites such as the lead mines along the Hass Burn, the charcoal-burning platforms in Tornat Plantation (by South Glen, Palnackie), the jetties and tramway which serviced the Kipp Quarries, or Glenstocken quarry, at Gutcher's Isle on the coast where the granite was worked for mill stones. Although not rich in minerals a variety of workings were scattered across the landscape. Copper was mined at Colvend and Hestan Island between 1770 and 1850, and the ore shipped to Swansea. Iron ore was extracted from Auchenleck, on the edge of the NSA, producing 50-70 tons per week to be sent by sailing ship from Balcary to Birmingham.

- 2.3.24 In the period of stability that followed the civil wars of the mid-seventeenth century, agriculture flourished, with large estates established around country houses such as Orchardton, Munches and Southwick. Gardens and woodlands were created, the remnants of which still survive, and agricultural improvements were undertaken.
- 2.3.25 The land was enclosed by dykes, to enable the raising of cattle, and was gradually improved through the introduction of fertilisers, fodder crops and drainage. The pattern of field boundaries that preceded the Improvements were partly reflected in the later 18th and early 19th Century enclosures as the irregular topography made it very difficult to straighten existing boundaries. This makes for a unique landscape, containing occasional fields with curvilinear boundaries, that the Improvers viewed as inefficient to agricultural production.



2.3.26 Relicts of the pre-Improvement farms are still evident in the landscape. Small areas of hill ground were often sub-divided between surrounding farms and delineated by stone dykes that still leave their mark on the landscape (eg. Kirkland Hill to the north east of Rockcliffe). In the rough pastures there are numerous abandoned farms with dilapidated dykes surrounding their sub-rectangular fields. Some examples of abandoned farms also survive within forestry plantations, their boundaries still marked on modern maps.

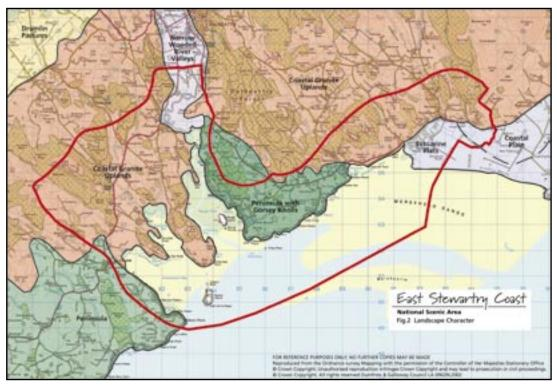
- 2.3.27 The Solway Firth, as well as being a source of food, also provided the major transport route. Palnackie was the main port in the Urr estuary, serving Castle Douglas and Gelston, with ships from all over the world bringing cargo such as slates, coal, Baltic timber and rags for the paper mill in Dalbeattie. Brick ballast from the sailing ships was used in the construction of some buildings in the village. Produce exported from Palnackie, and the smaller port of Kippford, included granite from the local quarries and agricultural produce.
- 2.3.28 The complex coastline of small bays was ideal for the smuggling trade, which at times during the 18th Century was second to farming as a money earner in the region. The Isle of Man was a major source of contraband goods, being independent of the Crown and its taxes. Items such as salt, tobacco, and spirits were brought to Scotland and then on to England on horseback. A notorious smuggling community was located at the head of the Torr peninsula, and caves in the sea cliffs provided hiding places for such goods.
- 2.3.29 The evidence of fishing may be seen in the last vestiges of fishtraps, such as at Rockcliffe, and the stake nets (for salmon and flounder) along the coast. Flounders were also traditionally caught by paddling in tidal creeks and spearing the fish trapped underfoot with a 'leister' or spear. Local fisherman also worked mussel beds near Castlehill Point and Hestan Island. Up until the early 18th Century the sea also provided salt, extracted in rock cut depressions, such as at Saltpan Rocks at Douglas Hall, Sandyhills Bay.
- 2.3.30 The development of the railway slowly reduced shipping and brought the first tourists to the area. The Colvend Coast became a popular destination for Victorians, enthusiastic about the benefits of sea bathing and able to enjoy the mild climate. The area became known as the 'Scottish Riviera', and holiday villas developed along the coast between Sandyhills and Kippford, .

Habitats and wildlife

2.3.31 The maritime cliffs of the East Stewartry Coast are nationally important for their seabird colonies. Sites of Special Scientific Interest (SSSI) have been designated at Port o'Warren, which has a large, long established cormorant rookery, and at Balcary Point where the breeding colony includes cormorants, guillemots and razorbills. Both sites are also rich in invertebrate species, some of which are at their northern limit in Britain.



- 2.3.32 The marshes and flats of the Upper Solway form one of the largest continuous areas of intertidal habitat in Britain, important internationally for its habitats and species, and nationally for its geomorphology (see Drift geology). The western reach of this European Marine Site is within the National Scenic Area, and habitats of note include Mersehead Sands, one of the main goose roosting sites in the Solway, the sand dunes and saltmarsh of Preston Merse, and the ancient oak woodland on the cliffs at Southwick.
- 2.3.33 The woodland at Southwick is owned and managed by the Scottish Wildlife Trust. The Royal Society for the Protection of Birds has developed Mersehead Farm, situated at the base of the wooded cliffs, as a wildlife reserve. The farm is managed specifically for



numerous trees are scattered throughout the landscape. Merse lines the head of the bays, its dark green appearance quite distinct from the adjoining land. On the promontories at Torr, Almorness and Glen Isle, policy woodland and small conifer plantations are interspersed with areas of rough grassland and gorse scrub on the more irregular, rocky ground.

breeding waders and wintering waterfowl and a visitor centre, bird watching hides and trails are provided. Rough Island, which is in the care of the National Trust for Scotland, is a bird sanctuary to which access is restricted at certain times of the year.

2.3.34 Areas of merse at the head of Auchencairn and Orchardton Bay, have also been designated as an SSSI due to the wide range of saltmarsh plant communities present, and the large numbers of wildfowl and waders visiting the site.

Current land use and landscape

2.3.35 This glaciated lowland coast has an open and irregular coastline with granite hills rising abruptly to enclose the bays. The hills are steep sided and rugged with large outcrops of rock at the summit and upper slopes. Sheep graze on the unimproved rough grassland and heather moorland on the upper slopes, the fields enclosed by dykes. Extensive coniferous plantations extend from the upper slopes to the flatter areas of till plain at the base of the hills. This lush flat land, stretching from Auchencairn to Palnackie, is predominately improved pasture with dairy cattle, sheep and some crops. The fields are larger than on the higher slopes, bounded by hedges, and

2.3.36 On the western shore of Auchencairn Bay the gently undulating landscape of small hills is divided by a mix of hedges, dykes and fences into medium sized fields. The improved pasture is grazed principally by dairy cattle with some stock and sheep. Hedgerow trees, small shelterbelts and plantations are prominent within this low undulating landscape. Restructuring of the large plantation block established on Rascarrel Moss is currently underway. As the land rises in the west,



National Scenic Area

panoramic views across the NSA and the Solway Firth can be taken from the viewing area on the A711. Due to the irregular topography within the NSA this is one of the few easily accessible viewing points.

2.3.37 The River Urr meanders through the flat narrow valley floor, contained by the lower forested slopes of the granite hills, its course delineated by riparian trees. During low tide the deep cut channel reveal large areas of mud and silt. Large fields of improved grassland, enclosed by hedges, lie in the flatter areas with dykes and outcropping rock occurring on the more elevated ground. Views from the valley are generally enclosed; however the large house and associated woodland at Munches, which holds a commanding position on the river, can be clearly seen from the surrounding area.

2.3.38 The headland at the eastern shore of Rough Firth, stretching from Kippford to Sandyhills is an uneven, hummocky landscape with rocky outcrops and associated gorse, creating prominent knolls within fields of improved pasture. Stone dykes generally bound the fields. The upper slopes of the coastal hills (Barcloy, White and Torrs Hill) remain largely unimproved with gorse scrub, and are used predominantly as rough grazing for cattle and sheep. There is no tree cover on the headland hills, however the remaining landscape has mature roadside trees, shelterbelts, small clumps of broadleaves, and a forestry plantation at Mark Hill. The topography and vegetation limit the inland views, but panoramic views across the Solway can be taken from the coast.

2.3.39 This stretch of coast is very popular with holiday makers and consequently tourism and recreation facilities are well developed. Numerous hotels, caravan and chalet developments provide accommodation within the area. Riding, golfing and marina facilities are available; and the numerous coastal and forest paths that have been established are well used.

2.3.40 The eastern end of the NSA is comprised of low lying estuarine flats, broken by an edge of sand dunes that stretch into the vast areas of sand exposed at low tide. Hedges mainly bound the large fields and a shelterbelt, dominant in the flat landscape, provides some shelter. Some cereal crops are grown, and sheep and cattle graze the improved pasture. The landscape is dominated by water; the meandering lower tidal reaches of the Southwick Water, the network of small channels dissecting the merse, and the flooding of the low lying fields in the wetter months. Although farmed the land is managed principally as a wildlife reserve (see Habitats and Wildlife).



3 WHAT IS SPECIAL ABOUT THE EAST STEWARTRY COAST

3.1 Introduction

- 3.1.1 The previous section describes the character of the East Stewartry Coast landscape and begins to suggest how it influences the quality of the scenery through the local mix of individual landscape elements, the landscape character types, and the way these elements and character types fit together.
- 3.1.2 Other less tangible qualities such as tranquillity, the emotional response of the viewer, cultural and historical associations and individual preferences for particular types of landscape and places, also affect the quality of the scenery. Although we all experience landscape in different ways there are certain types of scenery that contain qualities recognised and valued by very many people. This scenery is therefore generally perceived to be of outstanding natural beauty
- 3.1.3 The results of a questionnaire survey (see 1.5) confirmed that the landscape of the East Stewartry Coast is special (85% response from questionnaire statistics). But what is it about the scenery that makes it so attractive? The answer to this question forms the foundation from which the Management Strategy must be developed. The special qualities that combine to form the outstanding beauty of the area need to be identified and agreed, following which policies can be devised to ensure they are not eroded or lost.
- 3.1.4 How and why we derive these qualities from particular types of scenery is a very complex issue, and there is currently no agreed or accepted method as to how these qualities should be analysed. An approach to identifying the scenic qualities was therefore devised that combined the subjective evaluation of the landscape from broad consultation, with more objective research and analysis.

what is special





- 3.1.5 Workshop participants and those completing questionnaires were asked to identify what they valued most about the East Stewartry Coast what made it a unique, special place. The responses ranged from comments such as 'it's undiscovered' 'don't tell anyone about it', to qualities such as quietness and the pace of life, and to landscape features (natural and cultural) that are particular to the area such as Rough Island, Orchardton Tower and Mote of Mark. There was general agreement on certain qualities and features between groups at all workshops and in questionnaire responses.
- 3.1.6 The project officer, a professional landscape architect, has used these identified qualities to structure and inform an analysis of the scenic qualities of the NSA, based on desk study and field analysis. The scenic qualities of the East Stewartry Coast NSA are detailed below, with the words taken directly from consultations in italics.

3.2 Scenic Qualities of the East Stewartry Coast

3.2.1 The core qualities of the East Stewartry Coast are the *sheltered*, *enclosed* coastal landscape, valued for its *peacefulness*, intimacy and *sea views across the Solway*. The *irregular topography*, *indented coastline* and *variety* of land cover form a *managed* landscape of great *complexity* and *diversity*.

Complexity

3.2.2 A key quality in the East Stewartry Coast is the *mixture* of diverse landscape types and the intricate way in which they are interconnected. The variety of landscape types present within the NSA range from estuarine flats to granite uplands, a number of which can be seen or experienced in most views.

Types of landscape include: coastal granite uplands (Bengairn and Dalbeattie), open sea, mud flats, coastal flats, Dundrennan peninsula to the west of the bays and Rockcliffe Peninsula with gorsey knolls to the east. The granite uplands are divided by the narrow valley of the Urr (see Figure 2).

The *complexity* of the *coastline* and the *varied topography* is reinforced further by the following.

- The mixture of farming, forestry, tourism, settlements and natural habitat all found within a fairly narrow coastal strip.
- Shallow bays and promontories with a variety of sandy beaches and dunes, areas of merse and mudflats and woodland coming right down to the shoreline.





- The contrast between the wildness of some parts of the landscape and the managed agricultural land that are often in very close proximity.
- The diversity of views that can be seen, from panoramas across the landward hills and the Solway, to short views enclosed by the surrounding landform. Views are often concealed by the topography and woodland, allowing only glimpses of the scenery beyond, creating an adventure of views when travelling through the area – turn a corner on the road and a different view is revealed.



Intimacy of scale

- 3.2.3 This is a landscape focused around a series of bays and enclosed by the surrounding hills and islands. The topography, indented rocky coast and wooded promontories combine to create an intimate small scale landscape.
- The relationship of elements within this landscape affects their perceived scale

 the low enclosing hills seen against the backdrop of the estuary appear higher due to their contrast with the bays and Firth.
 The vast intertidal areas also emphasise the height of the dramatic cliffs.
- Distance across the bays appears to change

 opposing shores seem to be closer at low
 tide, with high tide making the bays appear larger.
- Much of the coastline is inaccessible by road reinforcing the sense of privacy and seclusion of the small bays and headlands.

Diversity

3.2.4 Differences in geology, topography and soils create the distinct and diverse elements of each landscape type and habitat within the East Stewartry Coast NSA. The variety of habitats include: coastal and marine (open sea, sea grass beds, estuary, merse, maritime cliff and slope, sand dune); farmland; upland heath; wetland (rivers and streams, floodplains at Mersehead, Colvend Lochs); and woodland (planted coniferous woodland, wild and scrub pasture, native woodland).

This range of *habitats* and the individual *landscape types* provide diversity within the landscape, displaying a wide *variety* of patterns, colours and textures.

- Patterns of small irregular fields that reflect the landform and are marked by a system of dykes and hedges.
- Pockets of native and broadleaf woodland scattered throughout the landscape, their coarse texture, and that of the scrub and grasslands, set against the smooth sand and mud.
- Meandering channel of the lower reaches of the River Urr and Southwick Water, and the wriggling pattern of channels on the merse.
- Rugged hills against the improved pasture and merse along coast.
- The hills and the surrounding fields interrupted by geology - with gorsey knolls and outcrops of granite poking through.
- The geology continues onto the coast forming the indented rocky shore, dramatic cliffs, islands, and a series of distinct large rock formations many of which have been named.
- Seasonal colour and pattern in the mixed woodlands, heathland and farmland including the flowering colours of gorse, heather, rhododendron (on the lower slopes of Bengairn), and the rich colours of wild flowers and grasses on Rough Island.
- The many shades of green from the dark green of the merse through to the lush green of improved grassland, and the mixture of greens in the broadleaf woodlands and conifer plantations.

Change/movement

3.2.5 Constant *change* and movement are vital ingredients in this *dynamic* landscape. The Solway appears to be a relatively 'gentle' body of water that contributes to the *peaceful* quality of the NSA, but the movement of the tide creates a dramatic effect on the landscape. Change and movement contribute to the scenic qualities through the following.



- The tidal cycle causes the emergence/ submergence of a vast intertidal area of mud and sand.
- As the causeways to Hestan and Rough Island are revealed the islands become attached or connected to the shore.
- The bays perceived as land that become flooded with water as the tide comes in.
- Wetlands, such as Mersehead, that become flooded with water over the winter months.
- The gradual silting of channels and rivers, and the accretion and erosion of the merse.
- Changing weather patterns apparent in the large sky as approaching storms blow into the estuary from the west. Cloud cover on Screel and Bengairn providing a local weather forecast.
- The changing intervisibility across the Solway border to the Cumbrian coast.

Light

3.2.6 The coast can often be sensed before it is seen, mainly due to the appearance of the sky over the water. The quality of the skyscape over the East Stewartry Coast is greatly valued due to the following.



- Sunrise, sunset and cloud patterns reflected in the large areas of sand and mud.
- Clarity of views provided by the good clean air.
- Sea views across the Solway constantly changing in response to weather conditions.
- Clear night skies due to the lack of light pollution.
- Varying opacity as rain showers travel across the Solway and mist settles in across the bays.
- · Winter mists and sea haars.



Sensory qualities

- 3.2.7 Some of the special qualities of the East Stewartry Coast are not visual the sounds and smells experienced when in the NSA can reinforce other qualities, such as *peacefulness* and a sense of *naturalness*. These include:
- the abundant wildlife, especially birds

 waders, skylarks and lapwings in Spring

 and colonies of sea birds on the rocky cliffs;
- flocks of birds taking off and landing on the merse, coastal flats, and intertidal areas;
- sounds and smell of the water;
- the mild and variable climate experienced in this sheltered landscape; and
- the wind and breezes across the bays.

Composition

- 3.2.8 The East Stewartry Coast is a landscape of complexity and variety with very few dominant features or orientation points between the surrounding hills and the coast. The *mixture of landscape* types, habitat and *landuse*, and the relationship between them is an important quality in this landscape.
- It is difficult to pinpoint one feature or element— it is the combination of them all that is outstanding.
- The bays act as a dynamic transitional zone
 part landscape and part seascape that adds to the complexity of the landscape.

Harmony

3.2.9 One of the qualities valued about the East Stewartry Coast is that it is a living, working landscape that retains a sense of naturalness and an unspoilt and uncommercialised feel. There is a balance of land uses, such as agriculture, forestry and tourism, and houses generally blend with the natural environment. There is a sense of harmony between the land and the people, and a rich history evident in the archaeological and maritime history. The landscape affords numerous opportunities for quiet appreciation and enjoyment, with beaches, yachting, golfing and fishing available, and numerous walks including long coastal paths and forest walks.





Landmarks

3.2.10 Landmarks, both natural and man made, act as orientation features in the landscape and are important contributors to the distinctiveness of the East Stewartry Coast. Among the most significant are:

- Screel;
- · Bengairn;
- · intertidal mudflats;
- · Cumbrian Fells;
- · Rough Firth;
- · Balcary point;
- · Hestan Island;
- Torr Point;
- Almorness Point;
- Rough Island;
- Castlehill Point, known locally as Castle Point;
- · Mote of Mark;
- · Sandyhills Bay; and
- Orchardton Tower.

3.3 Defining the boundary

- 3.3.1 Scottish Natural Heritage recognises the need to review the validity of the existing National Scenic Area boundaries. A new legislative basis for NSAs will need to be established as presently there is no statutory mechanism for altering the current boundaries.
- 3.3.2 The validity of the existing boundary was explored during the development of the Management Strategy. From the work undertaken to date it is apparent that a reconsideration of the boundary is warranted.

3.3.3 Transitions between areas of higher and lower scenic quality may sometimes be quite distinct and abrupt but more often they are of transitional nature with a gradual change as the special qualities become diluted. Many of the recognised scenic qualities of the NSA are present in the surrounding areas but are experienced to a lesser intensity. The landscape immediately surrounding the NSA is recognised as being of great importance within Dumfries and Galloway and has been designated a Regional Scenic Area. These locally designated scenic areas are protected through policy within the Structure Plan.

3.3.4 During consultations much discussion was held and many comments received regarding the boundary line. Some people felt that the special qualities of the East Stewartry Coast extended beyond the existing boundary. These comments will inform future work into the validity of the boundary (see Appendix 2 for a summary of the changes suggested), however any proposed changes will require more detailed and comparative analysis, discussion and debate than has been undertaken during the preparation of this Management Strategy.



Consideration should be given to the application of the Management Strategy outwith the current NSA boundaries. The extended planning controls regulating development can only be applied within the designated area. Dedicated funding would need to be focused on the NSA and its immediate environs. Guidance and advice on managing landscape change could be applied to those areas immediately beyond the boundary that are considered to display the recognised scenic qualities of the NSA. In land management terms this would go some way towards allowing a more practical application of the strategy covering whole farms, woods and forests, and not just the land within the NSA boundary.

4 THE CHALLENGE

se challenge

4.1 How we are looking after the NSA

- 4.1.1 Those living and working within the East Stewartry Coast National Scenic Area have an important role in its management. Some of the very qualities that are so highly valued today are a result of the careful stewardship undertaken by land owners and managers in the past and now. Control of development, ensuring high standards of siting and design, has also sought to conserve these qualities.
- 4.1.2 In addition to statutory planning control there are also a range of policies and associated initiatives and plans (outlined in Appendix 3) that are currently in place that support, or influence, the management of the landscape in the National Scenic Area.

4.2 What's changing in the NSA?

- 4.2.1 The East Stewartry Coast National Scenic Area is a special landscape that has occurred through a gradual process of natural and man-made change. Why should we now be concerned about the future of the area?
- 4.2.2 The landscape is always changing due to natural processes such as the erosion of sand dunes, erosion and accretion of the merse, and the management by man (eg. creation of flood

- banks, planting of woodland, changing farm practice). Man-made change is now much more rapid than in the past standardisation has increased the speed and extent of change (eg. Common Agricultural Policy, standard house design). Lots of small changes that may seem individually insignificant, such as not replanting fallen hedgerow trees or the dereliction of dykes, can together change the character and special qualities of the area.
- 4.2.3 Change is a natural part of progress and is therefore essential for the maintenance and development of the social and economic health of the NSA. The East Stewarty Coast is a managed landscape that has evolved principally in response to the economic decisions of land managers and landowners. Sympathetic management is essential to ensure the special qualities of the landscape are conserved.
- 4.2.4. What changes could threaten or enhance the scenic quality of the NSA and the quality of life of those living within it? Some factors that may threaten the scenic qualities, as identified in the previous section, are briefly outlined in Table 1 below. Opportunities for enhancement are discussed in Section 5.



National Scenic Area

Table 1		
Scenic quality		Factors affecting quality
Core qualities	Shelter	Loss of woodland
	Enclosure	Noise disturbance
	Peacefulness	
Complexity	Irregular topography	Loss of open slopes and visible rock outcrops
	Field patterns	Erosion or loss of key characteristics of landscape eg. dykes
	Native/broadleaf woodland	and hedges
	Mixed land-use	Loss of woodland
	Wildness/agricultural landscape	Changes to land use balance
	Geology	Changes or decline in agriculture Removal of gorse through improvement
	Merse, mudflats and sandy beaches	through improvement
	River and merse channels	
	Views and glimpses	
Scale	Intimacy	Land use balance - need woodland for intimacy
	Ambiguity of scale and distance	Interruption of views by intrusive elements
	Privacy	Screening at key viewpoints
	Views	Introduction of scale references into the bays
		Increasing numbers of visitors to secluded bays
Diversity	Landscape character	Erosion or loss of key characteristics – dykes, hedges, trees,
	Habitat	etc.
	Colour	Degradation or loss of visually significant habitats – gorse and woodland pasture, native woodland heathland, merse
	Texture	Reduction in key species
		Reduction in key species
Change/	Tidal	Climate change and sea-level rise
movement	Weather	Coastal defences
	Wildlife	Reduction in species
Light	Clarity of atmosphere	Air pollution
	Distant views	Light pollution
	Clear night skies	
	Varying opacity	
	Colours and cloud patterns	
Sensory qualities	Wildlife	Reduction in key species
quanties	Agricultural sounds and smells	Change in land use – loss of farm land, loss of stock
		Noise and disturbance from active water sports
		Water pollution
Harmony	Living, working landscape Unspoilt/uncommercialised	Changing population and age patterns – out migration and incomers
	Sensitive development	Decline in agriculture employment
	Archaeology and maritime history	Litter pollution
	Balance of land use	Increased suburbanisation
	Recreational value	Increased standardisation of buildings and roads
	neci cational value	Public utilities – phone masts, power lines etc
Landmarks	Orientation features	Maintenance and repair of structures and monuments
	Evidence of past use of the land	Loss of views to landmarks
	,	Loss of access
		Loss of their prominence in the landscape through
		inappropriate scale and location of new development

4.2.5 There are also many changes occurring that could positively benefit the National Scenic Area. The review of the Forestry Commission's Woodland Grant Scheme, currently being revised to the Scottish Forestry Grants Scheme, will allow greater targeting of grants geographically and in terms of woodland type. The introduction and development of agrienvironment schemes has also demonstrated a move towards more environmentally based support, which could support the objectives of the NSA (certain schemes have already provided assistance in the care of features in the landscape)

4.3 A Vision for the future

4.3.1 With the growing range of pressures on the East Stewartry Coast landscape outlined above, and in order to develop a strategy to manage change in the area, we must consider what we are aspiring to. What do we want this landscape to be like in the future and what do we want it to provide, recognising that the NSA is an important but not a controlling influence on many future changes? We want to enable the area to continue to evolve to meet out our future needs, rather than be fossilised. We want to conserve, rather than preserve, the current landscape.

4.3.2 The proposed vision for each of the three National Scenic Areas in Dumfries and Galloway is of a living, working landscape which provides a range of economically and environmentally sustainable land uses, supports thriving local communities with a high quality of life, and that can be enjoyed by the present and future generations.

4.3.3 Following from this vision the overarching aim of this Management Strategy is:

To recognise, protect, conserve and enhance the landscape character, scenic qualities and local distinctiveness of the East Stewartry Coast National Scenic Area, with particular reference to its natural and cultural heritage, and with regard to its economic well being.

4.3.4 Under this vision the following detailed aims have been identified:

Raise awareness, understanding, appreciation, support and responsibility for the East Stewartry Coast NSA amongst local communities.

Guide change arising from all forms of development (housing, servicing, business, retailing and tourism) to maintain the scenic quality of the National Scenic Area.

Assist land managers in safeguarding and enhancing scenic qualities through guidance, and by influencing the formulation of land management policy and its implementation.

Identify, conserve and where appropriate strengthen locally distinctive landscape features to reinforce the character of the landscape.

Reinforce and maintain the individual character of settlements within the East Stewartry Coast NSA.

Encourage enjoyment of the area where it is consistent with conserving and enhancing the environment, particularly where it plays a role in assisting economic and social opportunity.

Recognise, protect, conserve and enhance the landscape character, scenic qualities and local distinctiveness of the Nith Estuary National Scenic Area, with particular reference to its natural and cultural heritage, and with regard to its economic well being.



5 WHAT CAN BE DONE

5.1 Introduction

- 5.1.1 A list of issues currently causing change within the East Stewartry Coast NSA has been prepared from information gained during consultation and research. The issues have been organised into a series of eight topics covering the range of major activities and features that occur in the landscape: agriculture; woodland and farming; shoreline; nature Conservation; cultural heritage; development; infrastructure; and recreation and tourism.
- 5.1.2 There is a degree of overlap between these topics as an issue can affect more than one of them. To avoid repetition however the issues have been allocated to the most appropriate topic and therefore a certain amount of cross referencing is required.
- 5.1.3 The effect these issues have on the landscape is considered and opportunities for positively influencing change are identified. A proposed Plan for Action to deliver these opportunities is then set out in the next section. The code allocated to each opportunity provides a link to the individual actions given in the plan.
- 5.1.4 The three National Scenic Areas within Dumfries and Galloway lie in close proximity and are focused on river estuaries and bays. All three areas share many scenic qualities and landscape characteristics, and consequently the majority of issues affecting the landscape are common to all.

what can be done



5.2 Agriculture Issues and Opportunities Relevant Aim

Assist land managers in safeguarding and enhancing scenic qualities through guidance and by influencing the formulation of land management policy and its implementation.

Objective

Support the role of agriculture as a principal land use, seeking a viable agricultural economy and guiding change to conserve and enhance the scenic qualities of the National Scenic Area.

Description

- 5.2.1 The East Stewartry Coast is an agricultural landscape, primarily owned and managed by private individuals, and its continuing management is vitally important to the character and quality of the NSA landscape. The farms are predominantly mixed livestock dominated by grass for grazing, the production of silage and some hay. Some cereal production occurs around the head of Auchencairn Bay.
- 5.2.2 The NSA has been covered by the Environmentally Sensitive Area agrienvironment scheme, uptake of which has been high in the Stewartry, and grant aid has supported the maintenance of dykes to good effect (the scheme is now closed to new applications). A number of holdings have agreements under the Merse Management Scheme, funded and administered by SNH.
- 5.2.3 Interest in the recent (post Foot and Mouth Disease) Environment and Tourism Recovery Grant indicates farmers are amenable to well–designed schemes that include measures to conserve and promote the enjoyment of the landscape.





Changing support regimes

- 5.2.4 Changes in support are a key driver in determining land use and farming practices. In the past, farming subsidies were largely production related and were available, for example, for the improvement of marginal land and drainage of wetlands. This led to the loss of habitats such as gorse pasture, rough grassland, heathland and merse, and subsequent loss in visual diversity and supported species.
- 5.2.5 Introduction of agri-environment schemes (sequentially the Environmentally Sensitive Areas, Countryside Premium Scheme and then Rural Stewardship Scheme), indicates a move towards supporting environmentally friendly farming, for example by supporting the creation and management of hedges, dry stone dykes and wetlands. However, much agricultural support remains production driven.
- 5.2.6 The balance of support for forestry versus farming also influences land use choices within the NSA, with less productive upland areas on the enclosing hills (Screel, Potterland, Blackbellie, Mark Hill etc.), currently given over to forestry.





AGRICULTURE: Changing support regimes		
Key issues	Opportunities	Code
CAP reform Agri-environment	Support the prioritisation of landscape enhancement works within NSA within existing agri-environment schemes, for example in providing support for management and creation of a variety of habitats	A/Cs1
Integration of agricultural and forestry	Support the development of new schemes of whole farm support within the NSA as proposed in the Forward Strategy for Agriculture	A/Cs2
support mechanisms	Support the increasing integration of agricultural and forestry support systems and their prioritisation to support environmental, economic and social objectives within the NSA	A/Cs3

Farm diversification, changes in the type of farming

5.2.7 Farmers are also changing what and how they chose to farm, and are diversifying into other activities in response to changing economic conditions and support regimes, and more recently in response to Foot and Mouth Disease. These changes in turn affect the farmed landscape.

5.2.8 In terms of traditional farming activities, there appears to have been a reduction in the variety of crops grown, and a trend away from mixed farming towards pasture, causing a loss of visual and habitat diversity and a more uniform landscape. There has also been a significant decline in haymaking and an increase in silage production, leading to stocks of silage bales, sometimes sited in prominent locations

5.2.9 There has been a trend away from traditional hardy breeds leading to decline in grazing on unimproved grassland such as merse, affecting the appearance, and suitable habitat for geese, and causing a loss of local

character. More cattle now overwinter in sheds, dependent on silage production and resulting in slurry spreading, and fewer animals are visible in the landscape in the winter months.

5.2.10 Changing economics are also leading farmers to look at diversifying into other activities to bring in additional income. The highly scenic landscapes of the NSA present particular business opportunities for tourism and recreation based activities. In future there may also be a push for changes in land use to forestry, housing development or renewable energy, as well as recreation development (see relevant sections below). It will be important to ensure that new ventures reinforce the landscape character and scenic quality of the landscape. Examples exist elsewhere in Britain of integrated farm diversification support schemes that aim to encourage both business development and environmental enhancement (eg the Bowland Initiative in Lancashire).



AGRICULTURE: Farm diversification, changes in the type of farming				
Key issues	Opportunities	Code		
Farm diversification Loss of diversity in the farmed landscape	Support farm diversification projects which reinforce landscape character and scenic quality, for example through the provision of integrated support for both business development and environmental enhancement	A/Fd1		
Loss of traditional breeds Prominent silage bales	Investigate ways in which three NSAs designations within the region can be used to provide added value to local produce	A/Fd2		
	Encourage consideration of sensitive siting and colour of silage bales	A/Fd3		
	Support maintenance of grazing patterns on merse and coastal marshes	A/Fd4		
	Support stocking of traditional breeds on merse	A/Fd5		

Increasing mechanisation and amalgamation of farms

- 5.2.11 As farming modernises along with other industries it has become more mechanised, with the use of increasingly large and specialised machinery, and less labour. These changes are reflected in the farming landscape and the communities of the NSA.
- 5.2.12 Many farms have amalgamated due to the economies of scale, leaving redundant farm buildings, and yet new larger farm buildings are required. Traditionally farm steadings are well sited and adopt characteristic designs, and are often framed by trees. New larger farm buildings may have greater landscape impacts, and siting and design require careful consideration (see Development Issues and Opportunties section).
- 5.2.13 Large machinery requires large fields and wide gates and tracks. The loss of gateposts at narrow field openings and estate entrances can lead to a decline of local distinctiveness if not reinstated. Machinery is unsuited to undertaking many traditional land management techniques such as dyking, hedge laying, and coppicing. Less time and labour (and money) is available for non-essential landscape management leading to a decline in such skills.
- 5.2.14 Hedges and dykes are key characteristics of this landscape, reinforcing local character and distinctiveness, and providing evidence of historic land use patterns. Dry stone dykes reflect the local geology, crafts and traditions. Inappropriate

repairs of dykes (for example the use of mortar to secure coping stones), and the replacement of hedges and dykes with wire fences can erode local distinctiveness and detract from the appearance of the NSA. Management, maintenance and repair of traditional field boundaries (and buildings) is costly and dependent on a healthy agricultural economy.

5.2.15 Meanwhile the decline in rural jobs, compounded by lack of affordable housing, contributes to a drift of young people away from the area, and the general decline in local services, affecting the quality of life of the NSA.






AGRICULTURE: Increasing mechanisation and amalgamation of farms		
Key issues	Opportunities	Code
Redundant farm buildings Demand for new large farm buildings (see 5.7)	Seek to raise awareness of the landscape and cultural value of farm features such as field boundaries, gateposts etc, and provide information and management advice	A/lm1
Conservation of hedges, dykes and gateposts Loss of labour intensive land management skills and practice	Seek enhanced support for landscape management operations which support the objectives of the NSA, including for example the maintenance and repair of existing field boundaries, reinstatement of traditional gateways, the creation of new hedges, and the sensitive management of water courses within the NSA	A/Im2
Loss of local jobs and services	Support training in traditional techniques such as dyking, hedge laying etc	A/Im3
	Support local employment initiatives linked to environmental enhancement and land management to conserve the landscape of the NSA	A/Im4
	Support the continued and enhanced protection of locally distinctive features listed for historical interest such as gateposts	A/Im5

Farm woodlands and trees

5.2.16 Small woodlands, roadside avenues, hedgerow and mature individual trees are a characteristic feature of the farming landscape in parts of the East Stewartry Coast. There are several large estates where trees are a significant feature in the landscape, such as the avenue to Orchardton House. There has been a general decline in the management and the replacement of dead and dying trees, including the decline of policy woodland, shelter belts and small farm woodlands that are particularly characteristic to the area. A variety of reasons are involved, including less need for shelterbelts to protect stock in winter, shading of the grass crop, road safety concerns, Dutch elm disease, changing cutting methods and financial constraints. These issues are discussed further in 5.3 Woodland and forestry section.

AGRICULTURE: Farm woodlands and trees					
Key issues	Opportunities	Code			
Decline in management	See 5.3 Woodland and forestry section				
Lack of replacement					



5.3 Woodland and Forestry Issues and Opportunities

Relevant Aim

Assist land managers in safeguarding and enhancing scenic qualities through guidance, and by influencing the formulation of land management policy and its implementation.

Objective

Support the management of existing woodland, forestry, parkland and individual trees, and promote and encourage new planting design that will conserve and enhance the qualities of the landscape.

Description

- 5.3.1 Woodland and forestry make a significant contribution to the landscape of the East Stewartry Coast NSA. Cover ranges from individual mature and hedgerow trees (for instance the roadside oaks around Sandyhills), policy woodland (Munches, Orchardton and Southwick estates), shelterbelts (mature Scots Pine on the Rockcliffe and Dundrennan peninsulas), native woodlands (Gibbs Hole Wood) and productive forests (Screel and Mark Hill).
- 5.3.2 Ownership is mainly private apart from the large productive forests which are state owned and managed, and for which Forest Design Plans have been developed detailing their restructuring. South West Community Woodland Trust is developing woodland at Potterland using traditional woodland management methods. Individual trees and small woodlands are generally unproductive and therefore many are unmanaged.





- 5.3.3 A consultation process is established between the Forestry Commission, the Council, SNH and other statutory bodies over felling, restructuring and new planting schemes, with sites identified on the Commission's Public Register of New Planting and Felling Proposals. Current guidance on forestry includes the 'Landscape Design Guidance for Forests and Woodlands in Dumfries and Galloway', and the Local Forestry Frameworks (produced for Galloway and Langholm/Lockerbie) whose guidance can be generally applied.
- 5.3.4 Forestry is supported through the Forestry Commission's Woodland Grant Scheme, currently being revised as the Scottish Forestry Grants Scheme. On a much smaller scale there is also an Amenity Planting Grant Scheme (for proposals under 0.25 hectare) funded by SNH and administered by the Council, which has enhanced payment rates within the NSA.

Forests and woodlands

5.3.5 Forests and woodland contribute significantly to landscape character. For example broadleaf and mixed woodland are important to the visual diversity of the East Stewartry Coast – providing a variety of colour and texture throughout the year. Ancient and



long established woods of natural origin are important as visually distinct elements in the landscape as well as being very important for nature conservation eg. the oak woodland on the maritime cliffs at Southwick.

5.3.6 A major increase or decrease of tree cover can alter the character of the area. For example, the introduction of woodland would affect the open coastal character of the merse, Urr floodplain and Dundrennan and Rockcliffe peninsulas. The rugged, irregular topography of the coastal granite uplands may be obscured by woodland. The design and management of forests and woodlands also has a major effect on scenic quality and landscape character. Large productive forests require careful design to fit into the landscape, in terms their scale and shapes, edges and felling coups, and forestry extraction tracks. Small woods can obscure views, or appear incongruous if unrelated to the surrounding landscape character. Forests can affect longer views into and from NSA. For example Bengairn and Screel are prominent hills highly visible from the surrounding areas, and the panoramic views from these hills should be maintained. Meanwhile unmanaged woodland can detract from scenic

quality. Appropriate woodland management is therefore vital to conserve the scenic qualities of this NSA (eg. prominent woodlands such as the woodlands at Torr and Almorness peninsulas, and Southwick Coast Reserve are distinct features in the



landscape). The riparian woodland along the banks of the River Urr is visible from the surrounding hills and delineate the meandering lower reaches of the river.

5.3.7 Forests and woodlands also provide significant opportunities for recreation. Screel and Dalbeattie Forest have car parking facilities and walks and attract a high number of visitors. Forests can visually absorb a high number of visitors (and cars) without affecting the sense of remoteness and tranquillity of the rest of the area (see also 5.9 Recreation and tourism section).

WOODLAND & FORESTRY: Forests and woodlands		
Key issues	Opportunities	Code
Need for sensitive forest design	Seek to develop a vision statement for forestry within the NSA	W/Fw1
Lack of woodland management	Seek the inclusion of NSA objectives in all forest design plans	W/Fw2
Loss of small woodlands Conservation and expansion of	Encourage a high standard of design for forests and woodland in the NSA, including regard for key long views	W/Fw3
native woodlands Conservation and expansion of	Support and encourage the development and maintenance of recreational opportunities in existing forests.	W/Fw4
riparian woods Recreational opportunities	Increase awareness about the cultural heritage of woodlands and forests (eg. interpretation of charcoal platforms)	W/Fw5
	Support and encourage the regeneration and replanting of small woods, shelterbelts and riparian trees, including the renewal of boundaries where necessary.	W/Fw6
	Encourage the introduction of shelterbelts for framing and shelter for new development where appropriate (through WGS and planning conditions), and in accordance with relevant design guidance	W/Fw7
	Support the provision of advice on conservation and sustainable broadleaved woodland management	W/Fw8
	Encourage identification of opportunities for the expansion of native woodlands.	W/Fw9

Hedgerow, roadside and parkland trees

5.3.8 Hedgerows and hedgerow trees are characteristic of the more sheltered lowland parts of the NSA. A few avenues and individual trees are covered by Tree Preservation Orders, but most are not. Trees are being lost through old age, disease and felling, and are often not being replaced. Planting to replace individual mature trees and avenues must be undertaken well in advance to ensure visual continuity. Assistance is available through the Amenity Planting Grant Scheme. Assistance is also available through the Rural Stewardship Scheme within recognised designed landscapes. Parkland trees are a feature of the designed estate landscapes, and many roadside trees are present around Sandyhills, contributing to the scenic quality of the East Stewartry Coast.



WOODLAND & FORESTRY: Hedgerow, roadside and parkland trees		
Key issues	Opportunities	Code
Tree loss Loss of hedgerows Replacement of avenues	Seek to encourage the retention or replacement of avenues and tree lines as they are distinct features, reflecting estate and designed landscapes	W/Hr1
	Support the protection of important, threatened trees and avenues by Tree Preservation Orders	W/Hr2
	Seek to encourage the conservation and enhancement of parkland character, particularly within designed landscapes.	W/Hr3
	Seek to encourage the maintenance and replanting of hedgerows	W/Hr4







Relevant aim

Identify, conserve and where appropriate strengthen locally distinctive landscape features to reinforce the character of the landscape.


Objectives

Conserve and enhance the character and distinctiveness of the shoreline, whilst working with the natural coastal processes, and seek to minimise levels of water, air, noise and light pollution.

Encourage enjoyment of the area where it is consistent with conserving and enhancing the environment, particularly where it plays a role in assisting economic and social opportunity.

Description

5.4.1 The shoreline of the East Stewartry Coast is predominantly rocky, with the shallow bays at Auchencairn and Orchardton cut into the granite bedrock. Sea cliffs extend from Castlehill Point to Sandyhills, and westwards from Balcary Point. Sand stretches from Mersehead to Southerness, and dunes occur at Sandyhills Bay where efforts have been undertaken to stabilise the remaining dunes. Areas of merse occur at Southwick Water, and line the heads of the Bays and Rough Firth. At low tide large areas of sandflats and mudflats are exposed.



5.4.2 Southerness (immediately outwith the NSA) is one of the few areas designated as Developed Coastline in the Dumfries and Galloway Structure Plan. Rockcliffe and Kippford, former shipbuilding and fishing villages, are popular with holidaymakers, the marina at Kippford attracting recreational



sailors. Remnants of former jetties, stake nets and some wartime remains are still evident along the coast.

- 5.4.3 The beaches at Rockcliffe and Sandyhills are currently designated as Bathing Waters, and other smaller, more secluded beaches are located on the promontories. Coastal litter, principally sea borne, is evident along the shoreline.
- 5.4.4 An integrated and sustainable management plan for the coast and estuary, the Solway Firth Strategy, was published in 1998, and its implementation is being successfully achieved through the cross border Solway Firth Partnership.

Predicted sea level rise

5.4.5 Extensive areas of intertidal sand and mudflats are an intrinsic part of the scenic value of the East Stewartry Coast. As sea levels rise and are contained by barriers (sea walls, earth embankments) the intertidal area is squeezed, leading to the loss of visually distinct habitats and supported species. Traditional protection methods often interfere with the natural processes of erosion and accretion, and the existing hard engineering solutions are often visually intrusive. Managed realignment provides a more sustainable option, using intertidal habitats such as mudflats and merse to provide naturally efficient coast protection.

SHORELINE: Predicted sea level rise			
Key issues	Opportunities	Code	
Coastal protection versus managed realignment	Link with existing strategies including the Solway Firth Strategy and Management Strategy for the Inner Solway European Marine Site and the study on the potential for managed realignment along the Inner Solway	S/SI1	
	Support development of a Shoreline Management Plan for the Solway	S/SI2	
	Seek improvements to the appearance of existing coastal protection when undertaking replacement or repair	S/SI3	
	Seek to support an approach of coastal realignment wherever appropriate (retreat the line of coastal defence)	S/SI4	

Pollution

5.4.6 Litter detracts from the scenic value and amenity of the shoreline, particularly on beaches. Coastal and sea borne litter is present all along the shoreline, with incidents of dumped and abandoned vehicles (Southerness). Dog fouling is also a problem on some beaches. However, strandlines form an important and sensitive habitat for rare plants and invertebrates.

5.4.7 Clear night skies can be affected by light pollution. The tranquillity of the NSA can be affected by noise pollution from active water sports and shoreline activities (see also 5.9 Recreation and tourism). Sewage pollution

and poor water quality can also detract from the scenic quality and amenity value of the area (see also 5.5 Nature conservation section).







SHORELINE: Pollution		
Key issues	Opportunities	Code
Litter Dog fouling Light pollution Noise pollution Water quality	Support initiatives to reduce coastal and marine litter	S/P1 S/P2
	Support initiatives to reduce dog fouling	
	Foster a sense of ownership and responsibility for beaches/shore amongst local communities.	S/P3
	Support endeavours to meet the highest water quality standards	S/P4

Shoreline activities including cockling

5.4.8 The shoreline is a key focus for a range of recreational activity, including walking, beach activities, water sports, and wildfowling (see Recreation and Tourism Issues and Opportunities). A traditional form of intertidal fishing (stake netting) is discussed in Cultural Heritage Issues and Opportunities.

5.4.9 Uncontrolled hand gathering of cockles has affected the amenity and tourism value of the foreshore and beaches, causing physical disturbance and damage, noise and visual disturbance from tractors and lorries. The fishery has now been closed by the Scottish Executive and may reopen only when stocks regenerate, and subject to sustainable management. Similar disturbance is also caused by increasing numbers of motor bikes and cars taking access across the foreshore between Mersehead and Southerness.

(See 5.8 Infrastrucure Issues ands Opportunities for a discussion of offshore infrastructure developments).

SHORELINE: Shoreline activities including cockling		
Key issues	Opportunities	Code
• Recreation (see also 5.9) • Cockling	Seek to reduce inappropriate vehicular access to foreshore.	S/Sh1
J	Support ongoing moves to achieve sustainable fisheries and promote acceptable working methods	S/Sh2

Coastal and maritime features

5.4.10 The evidence of former jetties, stake nets and harbours reflects the importance of the maritime history of the Solway. They provide a link with the past and contribute to the character and distinctiveness of the coast. The harbour at Palnackie is under used by river traffic. These are discussed in 5.6 Cultural Heritage Issues and Opportunities.

SHORELINE: Coastal and maritime features		
Key issues	Opportunities	Code
• Loss of jetties, quays (see5.6) • Loss of stake nets (see5.6)	Seek to encourage the use of maritime features that remain in working order	S/Cm1



5.5 Nature Conservation Issues and Opportunities

Relevant Aim

Identify, conserve and where appropriate strengthen locally distinctive landscape features to reinforce the character of the landscape.

Objective

Conserve and enhance the diverse habitats and species of the National Scenic Area which contribute to its scenic value.

Description

- 5.5.1 Important sites for nature conservation are generally those that have remained least cultivated or disturbed by humans, although in some cases active management is needed to maintain or enhance their wildlife value (such as the control of water levels at Mersehead Farm). The coastline of this NSA has several such sites, some of which have been designated for their international, national and local importance for nature conservation (see Appendix 4), and to ensure their appropriate management and conservation.
- 5.5.2 Sites managed by conservation organisations include: the Scottish Wildlife Trust Reserve at Southwick Coast; the Mersehead RSPB Reserve; and the National Trust for Scotland own and manage land at Rockcliffe and Rough Island. Designated Local Wildlife Sites within the NSA are located at: Clifton Farm; Castlehill Point; and Almorness. Two further Local Wildlife Sites occur just outwith the NSA at Rascarrel Moss and Southerness golf course.
- 5.5.3 The variety of different habitats and species within the NSA are an intrinsic part of the appeal of this landscape. The continuing management of the woodland, heather moorland, gorse scrub, merse and intertidal habitats are therefore necessary to safeguard the character and scenic quality of the NSA.

Perception of wildlife value

- 5.5.4 Some landscapes can be of low biodiversity interest but have a high scenic value. For example, many people see improved pasture as a lush green ordered landscape that is visually pleasing, though agricultural improvement may have led to less diverse grassland. However, there are many examples of habitat and landscape value working together to create scenic landscapes which are valued for their 'naturalness', such as heather moorland, merse or broadleaved woodland. Wildlife itself contributes to our experience of the NSA, for example the sound and movement of birds, and the fish stocks in the river Urr.
- 5.5.5 Many people wish roadside verges were frequently mown and looked 'tidier'. However verges provide an important habitat of mixed grasses and wild flowers, supporting a variety of species (formerly found along field margins). Others are aware of the loss of wild flowers from field edges, and appreciate diverse swards on verges.





NATURE CONSERVATION: Perception of wildlife value		
Key issues	Opportunities	Code
Sense of naturalness Experience of wildlife	Raise awareness of the links between landscape and biodiversity	NC/P1
Management of road verges	Support delivery of the Local Biodiversity Action Plan within the NSA	NC/P2

Decline of habitats and species

- 5.5.6 The visual characteristics of different semi-natural habitats often contribute to the landscape character and scenic quality, such as the gorse pasture around Sandyhills. The combination of these habitats is a core quality of the East Stewart Coast NSA. Sites and habitats important for nature conservation are often areas of poorer quality land that have remained free of recent land management change (such as agricultural improvement, or the introduction of non-native forestry). Decline in such habitats has also led to a decline in certain species.
- 5.5.7 It is important to conserve habitats on more marginal land where they contribute to scenic value and biodiversity. Many of these habitats depend on less intensive management to remain in good health (for example grazing at low stocking densities on the merse and gorse pasture).



- 5.5.8 Changing farming practice has also led to the loss or neglect of small pockets of habitat which used to be found in the agricultural landscape, including field margins, wetland areas, hedgerows and veteran trees (see also 5.2 Agriculture and 5.3 Forestry and woodland). There has been a decline in the species that were supported by these habitats. For example, the number of farmland birds has decreased due to fewer spring cereal crops, wetland drainage and a general intensification of farming practice.
- 5.5.9 Declining water quality can also lead to the loss of certain species, such as salmon. (Water quality issues are discussed further in 5.4 Shoreline). In certain places, large areas of invasive weeds, such as Japanese Knotweed are affecting scenic quality and biodiversity. This is a region-wide problem and eradication is very difficult and expensive.

NATURE CONSERVATION: Decline of habitats and species		
Key issues	Opportunities	Code
• Land use	Seek to raise awareness of habitat and species diversity in area	NC/Dh1
Decline in semi-natural	Support sustainable management of important habitats (eg wetlands and floodplains, merse, heathland), native woodlands and species (eg geese), through enhanced agri-environment scheme and other sources	NC/Dh2
• Loss of	Support provision of advice on habitat management (eg wetlands) and management for certain species	NC/Dh3
diversity • Decline in	Support conservation management and visitor facilities at Mersehead RSPB Reserve	NC/Dh4
certain species	Support conservation management at Southwick Coast SWT Reserve	NC/Dh5
• Invasion of alien species	Ensure habitat/visual diversity is incorporated in the design of new planting and restructuring proposals	NC/Dh6
	Seek to provide practical demonstrations of habitat management	NC/Dh7

5.6 Cultural Heritage Issues and Opportunities

Relevant Aim

Raise awareness, understanding, appreciation, support and responsibility for the East Stewartry Coast NSA amongst local communities.

Objectives

Support and encourage the conservation and management of the historic environment of the National Scenic Area, and promote the recognition and understanding of this unique heritage as an important contribution to local distinctiveness.

Encourage enjoyment of the area where it is consistent with conserving and enhancing the environment, particularly where it plays a role in assisting economic and social opportunity.

Description

5.6.1 The East Stewartry Coast NSA has a long and rich history of occupation and use, the evidence of which is still present in the landscape today. The designated Scheduled Ancient Monuments sites are: Orchardton Tower; Mote of Mark; Castlehill Point; Southwick Church; Manor House, Hestan Island; Nethertown Cottages Fort; and the forts at Seaside. Numerous further sites have been recorded that are of national and regional importance.



5.6.2 Many planned estates are evident in the East Stewartry Coast NSA, making an important contribution to the landscape's character, and which contain features of historic interest (see also 5.2 Agriculture and 5.3 Forestry and woodland).



The designed landscape of Barnhourie Mill is included in the national 'Inventory of Gardens and Designed Landscapes in Scotland', and a further seven policy landscapes have been identified within the NSA. The Inventory lists what were then considered the most important sites in Scotland (it is currently the subject of revision), and comprise a national resource in cultural heritage terms, and therefore merit safeguarding and appropriate management.

5.6.3 This is a landscape that has inspired many writers and artists over the centuries, and influenced local tales, customs and traditions.

Historic landscapes

5.6.4 The landscape between identified sites of archaeological interest is important and can tell us as much about the past. The pattern of the landscape and its boundaries and divisions reflect many thousands of years of human activity. This pattern provides evidence of how the land was managed in the past, and contributes to the present landscape character.

5.6.5 Historic Scotland and the Royal Commission for Ancient and Historic Monuments in Scotland have undertaken a Historic Land-use Assessment (HLA) of the NSA and surrounding landscape. The assessment identifies the various different historic and relict land-uses evident in the present day landscape, information that will further our understanding of the distinctiveness of the East Stewartry Coast NSA. Knowledge of how the landscape has been formed and used in the past can help develop a new understanding



and appreciation of its special qualities and foster an interest in its future management. A report summarising the findings has recently been published. (See also 5.2 Agriculture and 5.5 Nature Conservation for further discussion on field boundaries).

CULTURAL HERITAGE: Historic landscapes		
Key issues	Opportunities	Code
Historic character of enclosure	Raise awareness of the cultural dimension of the landscape	CH/HI1
Historic character of settlement pattern	Consider important examples of historic land-use patterns in undertaking land use change	CH/HI2
Contribution of estate policy landscapes	Conserve the designed landscapes within the NSA (those listed on Inventory and those non Inventory sites that contribute significantly to the landscape of the NSA	CH/HI3

Archaeological sites

5.6.6 Prominent historic features in the landscape act as landmarks contributing to the distinctiveness of the landscape and are greatly valued by residents and visitors. The visible evidence of previous occupation of the land in the form of archaeological sites contributes to the scenic quality and enjoyment of the landscape. Inappropriate land use or management can erode archaeological or cultural heritage sites and features.

5.6.7 Many other archaeological sites of national and regional importance exist within



the area that could potentially provide understanding and interpretation of the NSA's landscape. Important historic buildings are listed by Historic Scotland. These are discussed in 5.7 Development Issues and Opportunities.



CULTURAL HERITAGE: Archaeological sites		
Key issues	Opportunities	Code
High	Seek to safeguard	Ch/A1
concentration	important	
of	archaeological sites	
archaeological	within the NSA	
and historic	from damage and	
features	disturbance	
	Seek to collate	Ch/A2
	information on and	
	raise awareness	
	of significant	
	archaeological sites	
	within the NSA	

Maritime heritage

- 5.6.8 Traditional fisheries are a distinctive feature of the Solway coast. The traditional stake netting technique is still undertaken along the coast and contributes to local distinctiveness, but is slowly being lost.
- 5.6.9 The former importance of the Solway and the Urr as transport routes is reflected in the remains of jetties, harbours, and ship wrecks along the coast that add to the scenic quality and cultural heritage of the area. The indented rocky coast was well used by smugglers. There are also some wartime remains evident. Many of these features falling into disrepair, and some will be lost to the sea.

National Scenic Area

CULTURAL HERITAGE: Maritime heritage			
Key issues	Opportunities	Code	
Local distinctiveness of traditional fisheries Disrepair and lack of uses of jetties and harbours Wartime heritage	Seek to raise awareness of the area's maritime heritage	CH/Mh1	
	Seek to recognise and encourage sustainable traditional activities that contribute to local distinctiveness	CH/Mh2	
	Seek to conserve and interpret visible evidence of the former fishing and maritme history of the Solway, including jetties, quays, wrecks and examples of stake nets.	CH/Mh3	
	Develop educational and tourism opportunities	CH/Mh4	
	Encourage the consideration of protecting traditional netting when selling fishing rights.	CH/Mh5	





Literature, art and folklore

5.6.10 The Solway coast has long been popular with artists and crafts people, and has featured in literature. For example SR Crockett's 'The Raiders' was inspired by Hestan Island, and when an excise officer, Robert Burns was stationed at Balcary Bay. There are also numerous local tales and fables which contribute to local distinctiveness. Such material can be used to highlight the special qualities of area and strengthen a sense of ownership and care for the National Scenic Area.

CULTURAL HERITAGE: Literature, art and folklore			
Key issues	Opportunities	Code	
Contribution of art, literature and folklore to local identity	Seek to encourage and support creative arts that increase awareness of the landscape and cultural heritage of the NSA	CH/La1	
	Seek to develop educational and tourism opportunities	CH/La2	
	Encourage interpretation of landscape and cultural heritage interest to schools, residents, tourists and others interested in the area.	CH/La3	
	Increase public awareness of all aspects of heritage through interpretation	CH/La4	





Relevant Aims

Guide change arising from all forms of development (housing, servicing, business, retailing and tourism) to maintain the scenic quality of the National Scenic Area.

Reinforce and maintain the individual character of settlements within the East Stewartry Coast NSA.

Objective

Reinforce and maintain the individual character of settlements within the National Scenic Area, and ensure new developments reinforce the character of this landscape.

Description



- 5.7.1 The main villages in the East Stewartry Coast NSA are Palnackie, Kippford, Rockcliffe and Colvend. Granite and greywacke are the traditional building materials in the settlements, rural buildings are mainly whitewashed rubble walls and the large country houses are usually unpainted dressed stone.
- 5.7.2 There have been a small number of houses built within the NSA over recent years, and there are presently a number of sites with planning permission, principally in Kippford.
- 5.7.3 Policies, proposals and design guidance concerning development within the NSA are included in the Structure Plan and finalised Nithsdale and Stewartry Local Plans and 'Caring for the Built Environment'. Within the finalised

Local Plan there is an allocation for 19 houses in the area as well as infill opportunities identified in some villages.

5.7.4 Some newer developments have been very successful in respecting and reinforcing local character. However, because there was no advice identifying the special qualities of the NSA, certain new developments have eroded local distinctiveness.

New developments within settlement

- 5.7.5 Settlements reflect and reinforce landscape character and distinctiveness, and contribute to the scenic quality of the area. Character is influenced by factors such as the style and detailing of the buildings, layout of the settlement, geology, historic development and its setting within the surrounding landscape.
- 5.7.6 The boundaries to settlements are as important as the historic core in terms of landscape impact. New peripheral developments can alter the distinct town/ country edge, leading to a more a suburban character. Views from the surrounding landscape and approaches into the settlements are important in how we experience the landscape.
- 5.7.7 There is a need for well designed and sited new housing in settlements. Standardisation of house design and layout throughout the country leads to an erosion of the distinct character of each settlement. New developments, which respect local distinctiveness, can contribute to scenic quality.
- 5.7.8 Lack of affordable housing (and employment opportunities) has compounded the out migration of younger people, creating a trend towards villages becoming commuter settlements and retirement locations, and leading to a closure of local facilities. This could affect the valued quality of harmony within the NSA and dilute the current connection between those living in settlements and their long connection to the surrounding landscape. Harmony between town and country is an important quality of the East Stewartry Coast NSA.

DEVELOPMENT: New	development within settlements	
Key issues	Opportunities	Code
Distinctive character of settlements	Seek to recognise and raise awareness of the distinct character of settlements within the NSA, and the need to conserve that character	D/Ns1
Need for new	Seek to identify key design requirements of new development within the NSA	D/Ns2
housing Need for affordable housing	Seek to reinforce the distinct character of settlements through the sympathetic siting, layout and design of new developments that respects the existing structure and layout of settlements.	D/Ns3
	Seek to ensure existing policies and design guidance concerning development within settlements are rigorously enforced, ensuring new developments are located within settlement boundaries, and appropriate planning conditions are applied	D/Ns4
	Encourage assessment of the impact of any developments on key views around settlements	D/Ns5
	Seek to promote the NSA as an area of design excellence, encouraging appropriately designed modern buildings that reflect local character and sense of place, avoiding poor imitation of past building styles, and encouraging housing of architectural merit in prominent locations. Encourage the involvement of professionals with relevant experience in the design of innovative and sympathetic proposals.	D/Ns6
	Seek to encourage sustainable housing design within the NSA	D/Ns7
	Support the provision of appropriately designed affordable housing within the NSA	D/Ns8
	Support schemes for assisted/joint purchasing for rural families in rural locations	D/Ns9

New Development in the Countryside

5.7.9 National Planning Policy Guidelines presume against new housing in the countryside. Incremental development in the countryside that is unsympathetic to the character of the area can affect its scenic quality. Capacity for such development varies according to landscape type, for example a building within a flat open landscape will be more visually intrusive than within a wooded landscape.

5.7.10 Many of the design issues discussed in relation to settlements are equally applicable in the countryside. Outbuildings and inappropriate boundary treatment can create intrusive elements, for example, suburban style boundary walls and fences or Leylandii hedges, poorly sited oil storage tanks, and the conversion of former agricultural land into gardens. Care should be taken in the design of such features.

5.7.11 Large agricultural buildings can become dominant features in the landscape and overwhelm traditional farm buildings.

New materials can be more obtrusive in the landscape than traditional ones. However, careful siting and design can help to mitigate impacts, for example, respecting the natural landform, planting trees to help tie new buildings into the landscape, and using appropriate muted and non-reflective finishes such as the traditional dark red colours of agricultural buildings which provide contrast with the landscape and reinforce landscape character.

5.7.12 Tourism developments are discussed under 5.9 Recreation and tourism Issues and Opportunities.





DEVELOPMENT: New Development in the Countryside				
Key issues	Opportunities	Code		
Aspirations for housing in the countryside New agricultural buildings Recreational development	Seek to ensure National Planning Policy Guidance, Structure and Local Plan policies on development in the countryside and within small building groups is rigorously adhered to	D/Nc1		
(see 5.9)	Develop additional guidance on the siting and design of buildings in the countryside	D/Nc2		

Use and care of existing buildings

5.7.13 Traditional buildings provide a direct and important link to the past, reflecting how the area has developed, and contributing to its scenic quality and landscape character. As the costs of renovating traditional and listed buildings are high, unused buildings may fall into disrepair and will eventually be lost, eroding the quality of the NSA.

5.7.14 Restoration of buildings needs to be sympathetic to local character. The cumulative effect of unsympathetic minor works, such as window and door replacement, can affect the integrity of traditional buildings. Extensions, usually sited to the rear of a property, can have little visual impact from within settlements. However their effect may be significant from surrounding vantage points.



DEVELOPMENT:	Use and care of existing bu	ildings
Key issues	Opportunities	Code
Renovation and reuse of derelict and vacant buildings Alterations	Seek to encourage the re-use of redundant traditional buildings, for example for tourism business opportunities or affordable housing	D/Uc1
and extensions to traditional properties Care of listed buildings	Seek to reinforce the character of the NSA through the sympathetic restoration of redundant and dilapidated buildings	D/Uc2
	Seek to ensure existing policies and design guidance concerning extensions and alterations are rigorously applied within the NSA	D/Uc3
	Seek to provide additional guidance on the use of appropriate materials, techniques and design solutions	D/Uc4
	Support appropriate funding of the maintenance and repair of traditional buildings through Historic Buildings Grants Scheme and Town Schemes Grants and other sources	D/Uc5
	Assess the impact of alterations and extensions on key views	D/Uc6

Minerals

5.7.15 Potentially workable reserves of sand and gravel occur within the East Stewartry Coast NSA. Mineral working, despite being a temporary use of land, can cause significant disruption to the physical environment during extraction, and can have a permanent impact on the landscape.

DEVELOPMENT: Minerals				
Key issues	Opportunities	Code		
Sand and gravel reserves	Seek to ensure appropriate assessment of environmental impacts and generation of appropriate mitigation measures for any proposed sand and gravel extraction.	D/M1		
	Seek to safeguard key views	D/M2		

5.8 Infrastructure Issues and Opportunties

Relevant Aim

Guide change arising from all forms of development (housing, servicing, business, retailing and tourism) to maintain the scenic quality of the National Scenic Area.

Objective

Reinforce and maintain the individual character of roads within the National Scenic Area, and ensure new infrastructure developments reinforce the character of this landscape.

Description

- 5.8.1 The A710 and A711 regional distributor roads are the main routes within the East Stewartry Coast NSA, and generally run parallel to the coast along the base of the enclosing hills. A series of minor roads, some single track, provide access to the coast. The road from Auchencairn to Balcary Point is the only road that runs adjacent to the shore.
- 5.8.2 The growing dependence on cars has lead to an increase in traffic, and speeds, on the roads and a decline in local public transport service. Cyclists and pedestrians also use these roads, causing some concern for road safety.
- 5.8.3 Overhead cables are especially evident along road corridors and where they traverse the contours of the irregular topography, particularly at the coast. Some telecommunication masts are visible in the landscape.



Roads

5.8.4 The character of the road corridor is very important to the NSA, as it is the most common method of experiencing the landscape, and also reinforces landscape character, reflecting topography and historic land use and settlement patterns. The speed of travel



can significantly affect the experience of the landscape. At faster speeds only glancing sweeping views can be safely experienced, whilst slower travel speed allows views to be more safely enjoyed. Improvements such as the straightening of bends may cause an increase of traffic speed.

- 5.8.5 Road improvements may result in loss of landscape features such as hedges and dykes, gateposts, tree lines, bridges and milestones. Improvements may also introduce a more urban character, for example by introducing concrete kerbing or inappropriate lighting columns.
- 5.8.6 An increase in the volume and size of vehicles using roads affects their amenity value and landscape character by discouraging use by pedestrians and cyclists, causing damage to road verges by vehicle overrun, and increasing noise. A growing awareness and promotion of the NSA may put the network under further pressure, necessitating yet more improvements that may alter existing character.
- 5.8.7 Stunning views across Mersehead and the Solway are glimpsed when driving along the A710, but there are few viewing points, causing slowing of traffic and informal parking. Road signs and car parking are discussed under in 5.9 Recreation and tourism Issues and Opportunities.



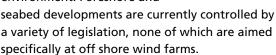
INFRASTRUCTURE: Roa	nds	
Key issues	Opportunities	Code
Character and quality of roads	Seek to promote sustainable transport solutions within the NSA (community transport/taxis/roving tourist mini-bus)	I/R1
Views from roads Increases in traffic	Seek to encourage high quality and innovative engineering solutions to road schemes within the NSA	I/R2
numbers and speed Signs (see section 4.9)	Seek to ensure road improvement schemes respect local landscape character and features, conserving features such as gateposts and bridges that reinforce the character of the area, and providing appropriate mitigation to reinstate and reinforce such features where necessary	I/R3
	Seek to maintain important views of the scenery from roads	I/R4
	Encourage use of the NSA as a showcase for management and maintenance of roads, for example improving the conservation value of road verges	I/R5
	Seek to reduce conflict between those using roads for key journeys and those travelling to enjoy scenery, for example by providing safe parking at key viewpoints.	I/R6

Power and telecommunications

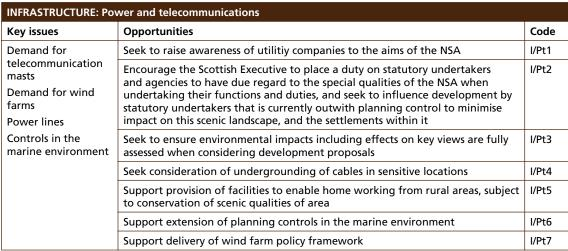
5.8.8 Overhead power lines, telecommunication masts, wind turbines and ancillary buildings can be intrusive elements in landscape. Capacity for such development varies according to landscape type eg. a mast within the coastal flats/merse will be more visually intrusive than within a wooded landscape. Developments outwith the NSA boundary can also affect scenic quality, intruding into key views and panoramas.

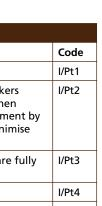
5.8.9 The area has recently seen interest in telecommunications masts. There may also be a move towards provision of small-scale wind generators, such as small turbines to provide energy for farm holdings. At the time of writing a submission for an offshore wind farm (60 turbine) in the Inner Solway is being considered by the Scottish Executive.

5.8.10 Environmental Assessment is required for major infrastructure developments. The Structure Plan provides a presumption against applications for wind farms of three of more turbines within the NSA. Current planning controls do not regulate development within the marine environment. Foreshore and



5.8.11 Pipelines tend to have less long term visual impact provided they are carefully routed through less sensitive areas of improved agriculture, and provided careful reinstatement and enhancement of affected landscape features is carried out.





5.9 Recreation and Tourism Issues and Opportunities

Relevant Aim

Encourage enjoyment of the area where it is consistent with conserving and enhancing the environment, particularly where it plays a role in assisting economic and social opportunity.

Objective

Develop the potential for sustainable tourism and recreation activities within the National Scenic Area for the enjoyment and health of all residents and visitors, and to maximise benefits to the local economy.

Description

- 5.9.1 The East Stewartry Coast NSA provides outstanding scenery and wildlife, opportunities for quiet enjoyment, historic attractions and some sporting opportunities. The Colvend Coast is a well established destination for holidaymakers and offers a variety of accommodation.
- 5.9.2 Visitor attractions include: Orchardton Tower; Mote of Mark; Rough Island; Mersehead RSPB Reserve; Southwick Reserve; numerous beaches; marina facilities, a riding centre, coastal paths and golf courses.
- 5.9.3 Tourism is important to the economy of Dumfries and Galloway, and is largely dependent upon the quality and character of the landscape. Tourism can benefit local communities and the local economy through generation of income and support for local services and facilities.

Recreation and tourism development

5.9.4 The popularity of the coast for holiday makers is reflected in the number of hotels, guest houses, and bed and breakfast accommodation located throughout the NSA. Caravan parks, providing facilities for touring and static vans, are located at Palnackie, Kippford, Rockcliffe and Sandyhills. A large chalet park has been developed at Barend, Sandyhills. It is anticipated that there will be a continuing demand for caravan and chalet development.

- 5.9.5 Unsympathetic tourist development can have a detrimental impact on the landscape, eroding landscape character and affecting key views. Any tourism developments must safeguard scenic value.
- 5.9.6 Visitors who stay in the NSA will have more opportunity to enjoy the area and may bring greater financial benefits to the local economy. The quality of their accommodation will reflect on their experience of the NSA. Caravan and chalet parks can be visible and intrusive features in the landscape especially those located within open coastal areas.
- 5.9.7 Increasing visitor numbers leads to greater volumes of people and cars and can affect the tranquillity and amenity value of the area. There is a potential conflict of use on narrow roads with growing numbers of pedestrians, cyclists and cars (see also 5.8 Infrastructure Issues and Opportunities).





Countryside access

5.9.8 Walking, cycling and horse riding are enjoyed by residents and visitors to the area, and are ideal methods of enjoying the scenery of the NSA. The main providers of opportunities for informal access are farmers, land owners, local estates and Forest Enterprise. Many routes used by local residents are not signposted or formalised and are therefore seldom used by visitors.

5.9.9 The Council are developing access opportunities across the region in consultation with local communities through the Access Forum and in accordance with the Access Strategy. Proposed changes to access legislation will place a duty on the Council to develop and maintain a Core Path Network. A walking leaflet has recently been produced promoting paths in and around Dalbeattie and Colvend. At Dalbeattie Forest, just outwith the NSA, Dalbeattie Forest Community Partnership are developing a network of paths for the less able and a specialist mountain bike centre is being developed, part of the 'Seven Stanes' project being undertaken across the South of Scotland.



5.9.10 Access taken over farmland in an irresponsible fashion can lead to disturbance of stock and damage to crops. Informal access may cause (unintentional) disturbance or damage to landscape character, habitats and species. Disturbance will vary according to user numbers, habitat or character types, and time of year.

National Scenic Area

5.9.11 Formalised paths and tracks, and accompanying signage can also have a significant impact on the landscape. The use of inappropriate surfacing, such as tarmac surface in a rural location, appears incongruous. A careful balance between appropriate design, location and number of signs is required to prevent cluttering the landscape and eroding local distinctiveness.

5.9.12 Many visitors arrive at, and travel through, the area by car. The sign-posted Solway Coast Heritage Trail follows the A710 through the NSA, and links all three NSAs in the region. Stunning views across the Solway are revealed driving along this road, but there are few viewing points, causing slowing traffic and informal parking. Infromal parking on verges and roadsides can be dangerous and is inconvenient to other road users. However, provision of further parking in inappropriate locations may increase visitor numbers to more inaccessible locations, potentially causing disturbance to wildlife and affecting the sense of remoteness. Car parking provision needs to be carefully thought out as the location and size of car parks, signage to them and application of a charge can affect the distribution of cars and visitors throughout the NSA.




Other recreational activities

5.9.13 The attractive beaches within the NSA form an important recreational resource. Many residents and visitors enjoy the beaches at Sandyhills and Rockcliffe. Visitor pressure can disturb and damage the sensitive habitats on the shore. Litter pollution and dog fouling affects the enjoyment of beaches, sea borne litter being the main problem. (These issues are discussed further in 5.4 Shoreline Issues and Opportunities)

5.9.14 The distinctive wildlife and history of the NSA is a major asset for tourism and is the reason why many people visit the area. There are a number of more formal recreation attractions such as museums, historic buildings and monuments, and nature reserves.

RECREATION AND TO	URISM: Countryside access	
Key issues	Opportunities	Code
Accessibility of countryside within	Seek to increase opportunities for all residents and visitors to participate in quiet recreational activity	RT/Ca1
NSA Support of landowners	Seek to encourage the use of existing tracks, which avoids damage and disturbance to wildlife, farm livestock, agricultural land, or features of cultural interest.	RT/Ca2
Appropriate design and signposting of routes	Support the provision of planned and managed access through the development and implementation of the Core Path Network and Access Strategy	RT/Ca3
Disturbance to farming	Support initiatives aimed at packaging and promoting cycling breaks that link with local cycle and repair shops and accommodation	RT/Ca4
Disturbance to wildlife Management of car	Seek to encourage provision of sensitively sited and designed car parks, supported by a possible 'park and walk' initiative	RT/Ca5
parking	Seek to develop local links/spurs from the Solway Coast Heritage Trail to the coast	RT/Ca6
	Seek to encourage the use of public transport to reach and explore the NSA	RT/Ca7





- 5.9.15 Traditional activities such the flounder trampling at Palnackie are distinctive to the area. The Urr has salmon, sea trout, and brown trout. The decline in fish stocks, due to a variety of reasons, reduces fishing opportunities and affects amenity value.
- 5.9.16 The number of golf courses and driving ranges is increasing across Dumfries and Galloway. Golf courses need to be sensitively designed and located or they can undermine landscape character by introducing a highly managed element into the landscape, particularly when adjacent to unimproved land, such as on coastal headlands.
- 5.9.17 The scenic qualities of the NSA can also be experienced from the Solway. Powered water sports such as jet-skis cause noise and habitat disturbance and these activities may increase due to restrictions coming into force in the Lake District.

Marketing, promotion and interpretation

- 5.9.18 The NSA has a very low profile at present and is not actively promoted. There is an opportunity to raise awareness of the NSA and link with the wider promotion of Dumfries and Galloway through the developing Tourism Strategy. A degree of caution is required, however, as inappropriate promotion may indirectly increase pressure on the core qualities of the NSA.
- 5.9.19 Signs can be used to raise awareness of the NSA and the facilities within it, but too many signs can clutter the landscape and introduce an 'urban' element into rural landscapes. Excessive standardisation of signage can erode local distinctiveness.
- 5.9.20 The quality of the visitor experience of the NSA can be improved through good quality information and interpretation. This material can play a vital part in raising awareness of the special qualities of the area and influence the distribution of visitors throughout the NSA.
- 5.9.21 Local people contribute to the distinctiveness of the NSA and give a strong identity to the area. Many have a detailed knowledge and understanding of the landscape and have been involved in its stewardship. The communities of the East Stewartry Coast NSA have a valuable role to play in the development of any interpretative material, particularly their involvement in guided walks and talks.

RECREATION AND TO	OURISM: Other recreational activities	
Key issues	Opportunities	Code
Quality of beaches	Seek to promote responsible behaviour by beach visitors	RT/Oa1
Contribution of museums, reserves	Support development of appropriate facilities and interpretation at established visitor attractions and nature reserves	RT/Oa2
and other formal recreational	Seek to raise awareness of opportunities for traditional countryside pursuits	RT/Oa3
facilities	Seek to support involvement in sustainable traditional countryside sports	RT/Oa4
Traditional countryside	Encourage potential of viewing the NSA from the coastal waters	RT/Oa5
activities Demand for golf courses	Seek to ensure golf courses fit well into landscape and reinforce the character of the surrounding landscape	RT/Oa6
Increase in water sports		

National Scenic Area

5.9.22 The current name of the NSA is unsatisfactory as it is not distinct enough geographically and is not locally acknowledged. The eastern section of the NSA has long been known, and promoted as the Colvend Coast (indeed the NSA is signposted as such from the A75), however this does not include Auchencairn and Orchardton Bay.



RECREATION AND TOURISM: Marketing, promotion and interpretation					
Key issues	Opportunities	Code			
Low profile of NSA	Link into the developing Dumfries and Galloway Tourism Strategy	RT/Mp1			
Lack of signs	Support and seek to develop the role of tourist information centre/advice	RT/Mp2			
Availability of NSA specific interpretation	Support initiatives for co-ordinated marketing and promotion of all tourist providers in the NSA	RT/Mp3			
Local knowledge	Seek a balance between maximising economic benefits from tourism whilst ensuring minimum impact on scenic qualities of the landscape	RT/Mp4			
	Raise awareness of the NSA by introducing signs from major routes through Dumfries and Galloway, and consider the need for additional signs to highlight key facilities such as beaches	RT/Mp5			
	Support the provision of interpretation at key sites	RT/Mp6			
	Consideration of a new name for the NSA	RT/Mp7			



6 MAKING IT HAPPEN

6.1 Action Plans

- 6.1.1 The previous section has set out the issues and opportunities to conserve and enhance the qualities of the East Stewartry Coast. A vision for the future of the NSA has also been set out, and the key to fulfilling this aspiration is the development of a clear programme of actions that will deliver the identified opportunities, and consequently meet the aims of the Management Strategy.
- 6.1.2 The landscape we value today is the product of the actions of many individuals, groups and organisations over many years, and it is therefore unrealistic to expect the Management Strategy to be delivered by one organisation. It must involve the many individuals, businesses, local communities, interest groups and public sector organisations with an interest in the area.
- organisations based locally and nationally, as well as individual land managers and the local community, will be involved in the delivery of these Action Plans. The type of role each partner undertakes will vary (for example advisory, consultative, implementation, etc.), the levels at which they work will be different local, regional, national and will happen over varying timescales. It must be recognised that the level of involvement of these potential partners in the delivery of actions is, in many cases, wholly dependent on the availability of resources. (List of acronyms provided at rear of document).

6.1.4 All the actions have been allocated a priority – high (H), medium (M) or low (L)-according to their importance in safeguarding the scenic qualities of the East Stewartry Coast. Timescales have also been indicated for each action (but are dependent on available resources) in the following terms:

Ongoing action (O)

Short term (S) - 1-2 years

Medium term (M) - 2-5 years

Long term (L) - over 5 years

The code numbers can be used to reference actions with the opportunities identified under each topic in Section 5.

- 6.1.5 The suggested actions have been grouped according to their function;
- Collaboration
- · Project development
- · Raising awareness and understanding
- Guidance
- Policy and legislation
- 6.1.6 To measure the progress in implementing the Management Strategy the Action Plans will be subject to monitoring and review. This regular monitoring and review process will highlight the need to refocus effort towards specific issues or particular areas of concern affecting the NSA and ensure the scenic qualities and landscape character are safeguarded. It will also allow the Action Plans to retain the flexibility to adapt to the availability of resources. A review of the Management Strategy itself will be undertaken in due course.

making it happen

6.1.7 AGRICULTURE ACTION PLAN

Objective:

Support the role of agriculture as a principal land use, seeking a viable agricultural economy and guiding change to conserve and enhance the scenic qualities of the National Scenic Area.

Action No.	Proposed Action	Potential Partners	Priority H/M/L	Timing	Code
	Collaboration				
1	Continue and further support and encourage farm diversification within NSA where it is consistent with planning policy and landscape character (for example through integrated business development and environmental enhancement projects)	SNH, FC, SEDG, SEERAD, SAC, DGC, NSA Officer, RSPB	M	Ongoing	A/Fd1
2	Support initiatives to develop a 'one stop shop' for advice and guidance on agri-environment issues	SH,SEDG, SEERAD, FWAG, SAC, RSPB	M	L	A/Cs1 A/Fd1
3	Seek to ensure the continuation of the Merse Management Scheme	SNH, Land managers	Н	S	A/Fd4 A/Fd5 NC/ Dh2
	Projects – research, development and implementation				
4	Explore the feasibility of a specific NSA agri-environment scheme to encourage appropriate management of landscape features/qualities	NSA Officer, NFUS, SLF, SAC, SEERAD, RSPB	Н	S	A/Im2 A/Fd5
5	Explore the feasibility of developing a supported land management apprenticeship scheme to ensure traditional skills are not lost	SNH, SEDG, NSA Officer	М	М	A/Im3 A/Im4
6	Explore mechanisms to enable additional environmental improvement and land management activities to be undertaken within the NSA, in agreement with landowners	NSA Officer, Land managers, SEERAD, FWAG	M	M	A/Im2 A/Im4
7	Give consideration to enhancing existing drainage management schemes to conserve/restore the natural characteristics and biodiversity of water courses	SEPA, SAC, Land Managers, UDSFB, SNH	M	M	A/Im2
8	Undertake redundant traditional buildings survey (building on the Listed Farm Steadings Project undertaken by Solway Heritage) and investigate support available for conversion works	NSA Officer, SNH, SH, SEDG, HS, SAC, SEERAD, Land Managers	Н	M	A/Im1
9	Support and encourage the development of 'specialist' local product markets which support the image of the NSA and the use of the NSA designation as a marketing tool ('Eat the View' initiative by Countryside Agency) to provide added value to local products, where it contributes positively to the image of the NSA	NSA Officer, SNH, SEDG, FC	M	L	A/Fd2 A/Fd2
	(See also Forestry & Woodland Action Plan re management of woodlands and See Cultural Heritage Action Plan re maintenance of dykes)				
	Raising awareness and understanding				
10	Encourage take up of existing grant/advice from SNH, FWAG, SAC, FC and SEERAD to conserve and reinforce landscape character (eg take up of RSS assistance for creation and renovation of dykes and hedges)	FC, SNH, FWAG, SAC, SEERAD	Н	S	A/Im2
	(See also Cultural Heritage Actions with regard to the farmed landscape)				
	Guidance				
11	Develop advice/guidance sheets on key landscapes features and their conservation to be made available to all those undertaking land management within NSA (eg. siting of bale stacks, conservation of dykes, woodland management)	NSA Officer, SNH, DGC, SH, RSPB, SAC, FWAG, FC,	Н	M	A/Fd3 A/Im1

	Policy and legislation				
12	Explore the possibility of adjusting current agri-environment support schemes to ensure recognition of NSA, and support for land management activities which contribute to scenic quality	NSA Officer, DGC, SLF, RSPB, SEERAD, SNH	Н	M	A/Cs1
13	Explore the potential benefits of Land Management Contracts or similar within the NSA	SNH, SEERAD, NFUS, SLF, RSPB, HS, DGC	Н	L	A/Cs2
14	Encourage increased integration of forestry and agriculture grant schemes	FC, SEERAD	Н	М	A/Cs3
15	Continue to apply Structure and Local Plan policies and guidance on rural development	DGC	Н	0	A/Im5

6.1.8 WOODLAND AND FORESTRY ACTION PLAN

Objective

Support the management of existing woodland, forestry, parkland and individual trees, and promote and encourage new planting design that will conserve and enhance the qualities of the landscape.

Action No.	Proposed Action	Potential partners	Priority H/M/L	Timing	Code
	Collaboration				
1	Continue established consultation process between FE, FC, DGC, SNH and local communities on forestry proposals	SNH, DGC, FC, FE, PWO, Communities	Н	Ongoing	W/Fw2
2	Continue partnership approach to agreeing and operating haulage routes	FC, FE, PWO, SEDG, DGC	Н	Ongoing	W/Fw1
3	Continue ongoing research of economic value of small woodlands and potential funding streams through Small Woods in South Scotland Working Group	FC, SNH, SE, SAC, NSA Officer	M	M	W/Fw8
4	Continue to develop recreational potential of forests	FC, FE, PWO, Communities	Н	Ongoing	W/Fw4
5	Support Dalbeattie Forest Community Woodland Partnership in the development of projects where applicable to achieve the aims of the NSA		Н	Ongoing	W/Fw5 W/Fw4
	Projects – research, development and implementation				
6	Develop a Roadside Tree Initiative to pilot the replacement of hedgerow trees and old individual trees/avenues without compromising road safety	SNH, DGC, NSA Officer	Н	S	W/Hr1
7	Explore opportunities to encourage replacement of parkland trees and management of habitat	NSA Officer, SH, SNH, Land Managers	Н	М	W/Hr3
8	Investigate scope for managing/reopening key views within forestry – link to footpath and road views	FC, FE, PWO, SNH, DGC, NSA Officer, Communities	M	М	W/Fw3
	Raising awareness and understanding				
9	Encourage take up of Scottish Forestry Grants Scheme to support the regeneration and management of native woodlands, shelterbelts and riparian woodland which support landscape character in the NSA	FC, SAC, SEERAD, SLF, NFUS	Н	Ongoing	W/Fw6
10	Encourage take up of Amenity Planting Grant in appropriate landscape character areas	DCG, SNH	Н	Ongoing	W/Hr4
11	Establish ways of disseminating Historic Land-use Assessment to raise awareness of historic features within woodlands and their cultural value, and assist in forest design to minimise impact on the cultural heritage	HS, RCHAMS, SH, DGC, NSA Officer	M	М	W/Fw5
12	Encourage the use of woodland planting to help integrate new development into the landscape	NSA Officer, DGC, Developers	М	M	W/Fw7
13	Support the provision of advice on the conservation and management of woodlands in the NSA	SNH, FC, SAC	Н	Ongoing	W/Fw8
	Raise awareness of the cultural value of woodlands – see Cultural Heritage Action Plan				
	Guidance				
14	Encourage use of Landscape Design Guidance for forests and woodland in Dumfries and Galloway	FC, FE, PWO, SNH, DGC	Н	Ongoing	W/Fw3
15	Promote findings and improve awareness of Local Forestry Framework guidance	FC, PWO, SNH, DGC	Н	Ongoing	W/Fw2
16	Encourage retention of saplings during hedge cutting in appropriate locations	NSA Officer, FWAG, Land Managers	Н	Ongoing	W/Hr1

17	Continue implementation of Forestry Guidelines (eg. Forest and Water Guidelines which take into account water quality in design and restructuring of woodlands)	FC, FE, PWO, Contractors	Н	Ongoing	W/Fw3 W/Fw4
18	Develop a vision statement for future of woodlands and forests in the NSA	FC, SNH, DGC, NSA Officer, Communities	М	L	W/Fw1
19	Include tracks in Scottish Forestry Grants Scheme applications and other Forest Design Plans but continue to delay construction, where possible, until trees grown (and improving extraction techniques may reduce need for tracks)	FC, FE, PWO	S	S	W/Fw3
20	Develop national guidance through Small Farm Woods Design Project (ongoing), combining functional needs of the wood (shelterbelt, shooting, etc) with design requirements	FC, Land Managers	M	L	W/Fw8
	Policy and legislation				
21	Seek to ensure target funding is available for appropriate new planting and management that contributes to the scenic value of the NSA eg. through the Scottish Forestry Grants Scheme and through the Amenity Tree Planting Grant	FC, SNH, DGC, NSA Officer	Н	Ongoing	W/Fw6 W/Fw7 W/Hr4
22	Continue to improve forest design and restructuring to support the aims of the NSA through Forest Plans and individual forestry grant proposals	FC, FE, PWO, SNH, DGC	Н	Ongoing	W/Fw2
23	Continue Council policy to seek public access agreements on FC land being sold where appropriate	FE, DGC	М	Ongoing	W/Fw4
24	Review the Regional Indicative Forestry Strategy to meet current Government guidance, continuing to take the NSA designation into account	FC, DGC	M	М	W/Fw9
25	Explore the potential for extending capital payments under current RSS for the planting and protection of parkland trees to include non-Inventory designed landscapes in the NSA	FC, NSA Officer, SEERAD, SNH	M	L	W/Hr3
26	Support delivery of the Scottish Forestry Strategy to further the aims of the NSA including diversification of farmland, development of new markets for timber and other woodland products, extending and enhancing woodlands where appropriate	FC, FE, SEDG	Н	Ongoing	W/Fw9

6.1.9 SHORELINE ACTION PLAN

Objectives

Conserve and enhance the character and distinctiveness of the shoreline whilst working with the natural coastal processes, and seek to minimise levels of water, air, noise and light pollution.

Encourage enjoyment of the area where it is consistent with conserving and enhancing the environment, particularly where it plays a role in assisting economic and social opportunity.

Action No.	Proposed Action	Potential partners	Priority H/M/L	Timing	Code
	Collaboration				
1	Co-ordinate with the Solway Firth strategy as it applies to the NSA	SFP, SNH, DGC, NSA Officer	Н	Ongoing	S/SI1
2	Support the programme of improvements to sewage treatment plants	SEPA, SW, DGC	Н	Ongoing	S/P4
3	Support introduction of Regulating Order and management plan for the cockle and mussel shellfisheries within the Solway Firth	SNH, DGC, SSMA, SE, RSPB	Н	S	S/Sh2
4	Support the study identifying potential areas of coastal realignment in the Inner Solway	SNH, DGC, NSA Officer, RSPB	L	Ongoing	S/SI4
	Projects – research, development and implementation				
5	Explore most effective way of cleaning up popular beaches through projects such as: - 'Adopt a Beach Initiative' - 'Clean Coasts Scotland' Initiative - Regular litter clean up by dedicated team working in NSA (eg. local community volunteers, etc.)	SFP, RSPB, NSA Officer, Communities, SEPA, SW	Н	S	S/P1 S/P2 S/P3
6	Undertake/develop projects with Solway Firth Partnership to achieve mutual aims and objectives – such as Marine Litter Project	SFP, SNH, NSA Officer, RSPB	Н	S	S/SI1
7	Identify and record evidence and condition of maritime features and examine mechanisms and funding streams for their conservation	SFP, SNH, HS, SCAPE, NSA Officer, Local History groups, Communities	Н	S	S/Cm1
8	Encourage appropriate use of Palnackie harbour by river traffic	Communities	М	L	S/Cm1
9	Explore methods of reducing inappropriate vehicular access to foreshore	NSA Officer, RSPB, SNH	M	M	S/Sh1
	Raising awareness and understanding				
10	Support and promote ongoing litter education programme	SFP, RSPB, Schools, SWEAP, Communities	Н	Ongoing	S/P1 S/P2 S/P3
11	Raise awareness about sources of marine litter	SFP	Н	М	S/P1
12	Encourage the seeking of advice from SNH and SEPA prior to undertaking coastal defence work, to ensure no detrimental impact on coastal processes	SNH, SEPA, SFP, DGC, HS	Н	Ongoing	S/SI3
	Guidance				
13	Consider implementation of innovative 'soft' engineering techniques which are visually acceptable	SFP, SNH, DGC, SEPA	L	L	S/SI3
14	Develop Shoreline Management Plan for the northern shores of the Solway	SFP, RSPB, SNH, DGC	М	L	S/SI2
	Policy and legislation				
15	Continue implementation of current Structure Plan policy on applications for protection against coastal erosion	DGC	Н	Ongoing	S/SI5
16	Consider potential for light pollution when assessing coastal development proposals	DGC	Н	Ongoing	S/P5
17	Continue implementation of current Structure Plan policy on coastal development	DGC	Н	Ongoing	S/SI5 RT/Rd3

6.1.10 NATURE CONSERVATION ACTION PLAN

Objective

Conserve and enhance the diverse habitats and species of the National Scenic Area which contribute to its scenic value

Action No.	Proposed Action	Potential partners	Priority H/M/L	Timing	Code
	Collaboration				
1	Support Urr District Salmon Fisheries Board in the sustainable management of fish stocks in the river	UDSFB, SNH, SH, GFT	М	L	NC/Dh2
2	Support implementation of Local Biodiversity Action Plans for Species and Habitats	LBAP Partnership (inc. FC, FE, SAC, SNH, DGC, SFP, RSPB), Communities	Н	Ongoing	NC/P2
3	Support implementation of the Road-side Biodiversity Action Plan to maintain important roadside habitats	SNH, DGC, Communities	Н	Ongoing	NC/P2
	Projects – research, development and implementation				
4	Support the management and interpretation of sites designated for their wildlife value	SNH, SH, SFP, NTS, RSPB, SWT, Communities	Н	М	NC/Dh1 NC/Dh3
5	Record problem areas of invasive weeds, and investigate the most appropriate methods for preventing spread and possible means of eradication	NSA Officer, Communities	M	L	NC/Dh3
6	Establish scale of noise pollution, identify its effective disturbance to wildlife within the NSA and assess the need for management	SNH, RSPB, SFP, NSA Officer	Н	М	NC/Dh2
	Raising awareness and understanding				1100
7	Raise awareness of and interpret nature conservation interest of NSA through annual programme of ranger led walks	DGC, FE, SNH, SFP, RSPB, SWT, NTS	Н	Ongoing	NC/P1
8	Raise awareness of and interpret nature conservation interest of NSA through ongoing communication and publicity of LBAP	LBAP, Partnership (inc. RSPB, SWT, DGC, FC, SNH, NTS)	Н	Ongoing	NC/Dh1
9	Support ongoing programmes of environmental awareness and understanding of wildlife value relevant to NSA	LBAP, Partnership (inc. SWT, NTS, SNH)	Н	Ongoing	NC/Dh1 NC/Dh4 NC/Dh5
10	Encourage uptake of Scottish Forestry Grants Scheme (under review) to improve biodiversity and recreational value of existing woods	FC, PWO	Н	Ongoing	NC/Dh2 NC/Dh6
11	Encourage uptake of SNH funded Amenity Planting Grant	SNH, DGC			NC/Dh2 NC/Dh6
	Guidance				
12	Provide advice on management of habitats that are intrinsic to scenic quality of NSA eg. merse, moorland, woodland, etc	FC, SNH, SH, SAC, FWAG, RSPB	Н	Ongoing	NC/Dh3
13	Support measures to encourage good agricultural practice to prevent diffuse run off	SEERAD, SEPA, SH, RSPB, SAC	Н	Ongoing	NC/Dh3
14	Promote best practice to prevent the spread of invasive weeds eg. knotweed, ragwort, etc.	SEERAD, SAC, RSPB	Н	Ongoing	NC/Dh3
15	Support demonstration of wetland management –Mersehead RSPB Reserve	SNH, RSPB	М	Ongoing	NC/Dh7
	Policy and legislation				
16	Ensure water quality standards are being maintained and all consented discharges meet national/international standards	SW, SEPA	Н	Ongoing	NC/Dh2
17	Support implementation of Water Framework Directive	SNH, SEPA	Н	Ongoing	NC/Dh2

6.1.11 CULTURAL HERITAGE ACTION PLAN

Objectives

Support and encourage the conservation and management of the historic environment of the National Scenic Area, and promote the recognition and understanding of this unique heritage as an important contribution to local distinctiveness.

Encourage enjoyment of the area where it is consistent with conserving and enhancing the environment, particularly where it plays a role in assisting economic and social opportunity.

Action No.	Proposed Action	Potential partners	Priority H/M/L	Timing	Code
	Collaboration				
1	Continue to develop the Sites and Monuments Record as it applies to the NSA	DGC, HS, Communities	М	Ongoing	CH/A2
2	Co-ordinate with Dalbeattie Community Initiative in the development of cultural heritage projects to achieve the objectives of the NSA	Dalbeattie Community Initiative, NSA Officer	Н	Ongoing	Ch/La2 Ch/La4
3	Co-ordinate with Auchencairn Initiative in the development of cultural heritage projects to achieve the objectives of the NSA	Auchencairn Initiative, NSA Officer	Н	Ongoing	Ch/La2 Ch/La4
	Projects – research, development and implementation				
4	Investigate the most effective way of conserving some stake nets along the coast	SFP, NSA Officer, Land Managers, SCAPE	Н	S	CH/Mh3
5	Encourage the consideration of protecting traditional netting when selling fishing rights	UDSFB, Land Managers, SFP	Н	M	CH/Mh2
6	Develop interpretative material for leaflets/interpretation boards/ guided walks/trails of maritime history	NSA Officer, SFP, DGC, DGTB, SCAPE, Communities	М	М	CH/Mh4
7	Assess need for production of landscape management plans for designed landscapes including their potential for interpretation and access	SNH, HS, Garden History Soc.	L	L	CH/HI3 W/Hr1 W/Fw6
8	Assess need for further Historic Land-use Assessment research or survey work	DGC, HS, RCAHMS	S	L	CH/A2
9	Encourage links with former trade ports across Solway eg.Whitehaven	SFP Marine Leisure Forum, Communities, NSA Officer	L	L	CH/MH1
	Raising awareness and understanding				
10	Development of a ongoing range of arts and culture projects for a variety of ages and interests eg.: - oral history of NSA - place names that reflect the landscape - 'postcards from the edge'- new views/poems about the shore to promote area	SFP, NSA Officer, Schools, Local Groups, Communities	Н	M	CH/Mh1 CH/La1
11	Give consideration to the promotion of landscape heritage and interpretation of the NSA through - pamphlets - guided walks (using local guides) - exhibition material - dedicated interpretation centre (for all 3 NSA's in D&G)	SNH, DGC, SH, SFP, NSA Officer, Local Groups, Communities	Н	S-L	CH/La2 CH/La3

12	Explore the application of the Historic Land-use Assessment to inform land use and landscape management decisions and to highlight areas of conservation concern (eg identify historically important field patterns)	SH, HS, RCAHMS, DGC, Local History Groups, Land Managers	Н	M-L	CH/HI1 CH/HI2
13	Develop ways of disseminating Historic Land-use Assessment information in an easily accessible way	SH, HS, RCAHMS, DGC, NSA Officer	Н	M-L	CH/La4
14	Develop landscape interpretation for schools/community groups – 'Behind The Scene' Box (using historic paintings and comparing them with current views, literature inspired by the area)	Local Schools, NSA Officer, Local Groups, Communities, DGC	М	M	CH/La2
15	Support development of local interpretation projects and events focusing on local history and traditions (eg. interpretation of charcoal platforms in old woodlands)	FC, SH, DGC, NSA Officer, Local History Groups, Community	М	Ongoing	CH/La3
	Guidance				
16	Continue to provide advice on management of archaeological features through Historic Scotland and Council Archaeologist	DGC, HS	Н	Ongoing	CH/A1
17	Encourage uptake of existing schemes that support conservation and appropriate management of archaeological or historic sites and historic landscape features	SH, DGC, HS, SEERAD	Н	Ongoing	CH/A1
	Policy and legislation				
18	Continue the protection and conservation of important historic and archaeological sites within the NSA by Historic Scotland and through the application of existing Council policies, and the implementation of appropriate planning conditions	DGC, HS	Н	Ongoing	CH/A1
19	Explore the potential for extending existing Rural Stewardship Scheme to include non Inventory designed landscapes in the NSA (capital payments under current RSS include restoration of gate piers, restoration of dykes, etc.)	NSA Officer, SEERAD, SLF, DGC	М	L	CH/HI3

6.1.12 DEVELOPMENT ACTION PLAN

Objective

Reinforce and maintain the individual character of settlements within the National Scenic Area, and ensure new developments reinforce the character of this landscape.

Action No.	Proposed Action	Potential Partners	Priority H/M/L	Timing	Code
	Collaboration				
1	Support initiatives enabling the development of affordable housing, and assisted purchasing schemes	DGC, Communities Scotland	Н	0	D/Ns8 D/Ns9
2	Support the use of sustainable housing design within the NSA	DGC, Developers	М	L	D/Ns7
	Projects – research, development and implementation				
3	Undertake audit to highlight extent of dereliction and vacancy within the NSA	SH, DGC, NSA Officer	Н	M	D/Uc1
4	Explore the need of undertaking an audit of distinct character of settlements and producing a statement of characteristics of built form/ design brief for each settlement in NSA to guide new development	SH, DGC, Communities, NSA Officer	Н	S/M	D/Ns6 D/Ns2
5	Investigate possibility of undertaking Village Design Statements – approach which involves the local community	SH, DGC, Communities, NSA Officer	М	M/L	D/Ns3 D/Ns2
6	Develop a map of key view points within and from NSAs to establish sensitive locations for development	SH, DGC, NSA Officer, Communities	Н	S	D/Ns5
7	Identify any particularly sensitive locations for development within settlements that require landscape guidance	SH, DGC, NSA Officer	М	S/O	D/Ns1
8	Investigate feasibility of supporting/developing/promoting a traditional tradesman team to undertake specialist work such as sash windows	DGC, NSA Officer, SEDG	М	М	D/Uc5
9	Explore the need for targeting existing funding schemes to the NSA- to encourage the appropriate restoration of vacant and derelict traditional buildings (listed and non listed)	DGC, NSA Officer, HS	М	M/L	D/Uc5
10	Support the introduction of facelift schemes for buildings within the NSA	SH, DGC, NSA Officer, HS	L	Ongoing	D/Uc2
	Raising awareness and understanding				
11	Continue promotion of Landscape Assessment and application of guidance through staff training, and establish ways of disseminating Landscape Character information more widely	SNH, DGC	M	S/O	D/Ns1 D/Ns2
12	Promotion of NSA special qualities and character, informed by the HLA, through ongoing training, communication and publicity	SNH, DGC, NSA Officer, HS, RCAHMS	Н	S/O	D/Ns1
13	Raise awareness of the need for the higher quality of design within the NSA, and encourage contemporary designs that reflect the distinctiveness of traditional buildings	DGC, NSA Officer	Н	S/O	D/Ns6
	Guidance				
14	Support the implementation of design guidance in Structure and finalised Local Plan, and 'Caring for the Built Environment'	DGC	Н	0	D/Ns6
15	Encourage a co-ordinated consistent approach to planning advice and issues is given within the NSA	DGC	Н	S/O	D/Ns4
16	Continue support for the developing protocol between Council and SNH with regard to development and natural heritage	SNH, DGC	М	S/O	D/Nc1
17	Assess the need for Policy and Guidance Note re siting and design of new housing in the countryside	DGC, NSA Officer	М	M/L	D/Nc2
18	Implement specific guidance on the siting and design of agricultural buildings (PAN 39 Farm and Forestry Buildings)	DGC, Land Managers	М	S/O	D/Nc2

19	Continue production of Townscape Appraisals in respect of Conservation areas within the NSA	SH, HS, DGC	Н	S/M	D/Uc2 D/Ns2
20	Develop further advice on the conservation of historic buildings	DGC, SH, HS	М	L	D/Uc4 D/Ns2
	Policy and legislation				
21	Continue implementation of existing policy and design guidance on development contained in Structure and finalised Local Plan, and 'Caring for the Built Environment'	DGC	Н	Ongoing	D/Ns1
22	Continue the programme of continuous assessment of listing buildings	SH, DGC, HS	Н	0	D/Uc2
23	Continue assessment of any proposals within Conservation Areas against Historic Scotland and DGC advice	DGC, HS	Н	0	D/Uc2
24	Continue implementation of existing policy and design guidance on listed buildings	DGC, HS	Н	0	D/Uc2
25	Continue to consider favourably appropriate small scale infill development which meet Council policy	DGC	Н	0	D/Nc1
26	Apply existing National Planning Policy Guidance and Council policy on housing in the countryside	DGC	Н	0	D/Nc1
27	Continue implementation of existing policy and design guidance on alterations and extensions	DGC	Н	0	D/Uc3
28	Continue to implement the current policy and advice on development within National Scenic Areas	SNH, DGC	Н	0	D/Ns3
29	Continue to implement the current policy and advice on development within Regional Scenic Areas.	DGC	Н	0	D/Ns3
30	Continue to implement current planning policy on minerals	DGC	М	0	D/M1

6.1.13 INFRASTRUCTURE ACTION PLAN

Objective

Reinforce and maintain the individual character of roads within the National Scenic Area, and ensure new infrastructure developments reinforce the character of this landscape.

Action No.	Proposed Action	Potential partners	Priority H/M/L	Timing	Code
	Collaboration				
1	Continue development of conservation lead management on rural roads within the NSA	DGC	Н	0	I/R5
2	Continue to encourage strategic approach from telecom providers and mast sharing	SEDG, DGC	Н	0	I/Pt3
	Projects – research, development and implementation				
3	Discuss viability of developing viewing points at key locations, and introducing a 'clear view' management programme	SH, NSA Officer, DGC, Communities, Land Managers	Н	S/M	I/R4 I/R6
4	Explore potential for developing scenic routes for visitors within (and linking) the NSA, connected to the existing Solway Coast Trail	SNH, SH, DGTB, NSA Officer	М	M/L	I/R6
5	Ensure that the advance notification of any works to be undertaken by public utilities is considered prior to commencement of works in NSA	NSA Officer, DGC, Public Utilities	M	М	I/Pt2
6	Assess need for removal of redundant radio antennae/masts prior to end of 10 year temporary permission period	DGC, Operators	М	M/L	I/Pt2
7	Assess extent of problem with conflicting road users (cars/bikes/walkers/horses) and consider solutions	NSA Officer, DGC, Access Forum, Communities	М	M	I/R6
8	Assess need for additional parking facilities within the NSA	NSA Officer, DGC	М	М	I/R6
	See Recreation and Tourism Plan for Signage				
	Raising awareness and understanding				
9	Incorporate environmental appraisal in all road work schemes within the NSA	DGC	Н	S/O	I/R2 I/R3
10	Ensure affects to NSA key views and scenic quality are carefully considered when considering potential developments outwith the NSA	SNH, DGC, SE	Н	S/O	I/Pt6
11	Give particular regard to landscape considerations in assessing and designing potential road improvement schemes within the NSA	DGC	Н	S/O	I/R4
12	Take particular account of NSA qualities in assessing notifications of minor works to public utilities	DGC	Н	S/O	I/Pt3
13	Establish discussion with Statutory Undertakers working group on conservation of landscape character	NSA Officer, DGC	Н	S/O	I/Pt4
14	Establish ways of disseminating Landscape Character Assessment to statutory undertakers and telecommunication providers	SNH, DGC	Н	S/O	I/Pt1
	Guidance				
15	Continue to implement current Council policy and SNH guidance on windfarms (Guidelines on the environmental impact of windfarms and small scale hydro electric schemes)	SNH, DGC	Н	S	I/Pt2 I/Pt3 I/Pt6
16	Assess need to formulate specific policy for small scale wind generators within or affecting the NSA	SNH, DGC	M	M	I/Pt3



	Policy and legislation				
17	Support implementation of Wind energy strategy within the Structure Plan	DGC	Н	0	I/Pt7
18	Continue the programme of listing unique roadside features	DGC, HS	M	0	I/R3
19	Continue implementation of planning policy on telecommunication and major infrastructure development	DGC	Н	0	I/Pt5 I/Pt3
20	Ensure mitigation and reinstatement works are undertaken following pipeline installation	DGC, Developers	М		I/Pt2 I/Pt5
21	Consider placing a duty on Statutory Undertakers to have regard to the scenic value of the NSA	SE	М	0	I/Pt1 I/Pt2

6.1.14 RECREATION AND TOURISM ACTION PLAN

Objective

Develop the potential for sustainable tourism and recreation activities within the National Scenic Area for the enjoyment and health of all residents and visitors, and to maximise benefits to the local economy.

Action No.	Proposed Action	Potential partners	Priority H/M/L	Timing	Code
	Collaboration				
1	Support implementation and review of D&G Access Strategy and the development of Core Path Networks within the NSA	SNH, DGC, DGTB, Access Forum, SH	Н	Ongoing	RT/Ca3
2	Support the ongoing development of recreational opportunities in existing forests	FC, FE, PWO, SEDG	Н	Ongoing	W/Fw5
3	Support promotion of locally produced food, crafts, etc in tourist outlets	SEDG, Business Operators	Н	S	RT/Rd8
4	Support the 'Access for Recreation Survey' (currently being undertaken for Solway Firth Partnership) that is assessing the impact of coastal access points on habitat.	SNH, NSA Officer	Н	S	RT/Ca2 Rt/Ca3
5	Support established quality assurance schemes for accommodation, visitor facilities, and green tourism	DGTB, VisitScotland Business operators	Н	Ongoing	RT/Rd7 RT/Rd2
6	Co-ordinate with DGTB in the development of projects to achieve the objectives of the NSA	NSA Officer, DGTB	Н	Ongoing	RT/Rd1
	(See Nature Conservation Action Plan re fish stocks in Urr)				
	Projects – research, development and implementation				
7	Support development of local footpath networks and walks leaflets within the NSA, working in association with Access Officers	SEDG, SNH, DGC, DGTB, Access Forum	Н	Ongoing	RT/Ca1 RT/Ca2 RT/Ca3
8	Consider the need for all abilities access within the NSA. Engage with local user groups to consider how the enjoyment of the NSA can be achieved at key viewpoints within and around the area	SNH, DGC, Capability Scotland, Access Forum, SH, NSA Officer, Communities	Н	S	RT/Ca1
9	Assess need for visitor management within the NSA to prevent pressure on sensitive locations and explore management solutions	NSA Officer, FE, RSPB, SNH, DGC, DGTB, HS, Access Forum	Н	М	RT/Ca2
10	Consider the need to review existing car parking to assess where improvements, such as resurfacing and interpretation etc., or other management changes are needed	Access Forum, NSA Officer, DGC	М	L	Rt/Ca5 Rt/ Mp6

11	Promote the use of alternative forms of transport within the NSA: Continue promotion of public transport links on tourist information Investigate opportunity to develop links from existing cycle routes to the coast. Consider development of a 'park and walk' initiative at key locations Explore desire for developing local touring mini bus providing scenic tour of area, and to allow access to coastal walks (drop off/pick up service) Support development of tourism and recreational opportunities	DGC, Business Operators, FE, RSPB, DGTB, Access Forum	Н	S/M/L	RT/Rd1 RT/Ca4 RT/Ca6 RT/Ca7 I/R1
12	that link with public transport network Seek to minimise the impact of existing caravan and chalet development on long views (including light pollution), and investigate funding for such mitigation measures	NSA Officer, Business Operators	Н	S/M	RT/Rd4 RT/Rd5
13	Assess provision for camping within the NSA (particularly in relation to walking and cycling routes) along with other forms of visitor accommodation	NSA Officer	М	L	Rt/Rd6
14	Explore the potential of developing further horse riding routes within the NSA	FE, Access Forum, Business Operators	М	М	RT/Ca1
15	Monitor use of powered recreational craft and assess need for zoning or attracting active water sports elsewhere in region	NSA Officer, SFP	Н	S	RT/ Mp4
16	Assess the need for developing a marketing plan for the NSA which could consider development of: - entrance features at key locations into the NSA - twinning with old trade ports such as Whitehaven (link with John Paul Jones), between resorts, and with Solway AONB - Joint action marketing within and between three NSAs	NSA Officer, SNH, DGC, DGTB, SEDG	Н	L	RT/ Mp3
17	Develop a strategy for signage within the NSA: - to ensure appropriate signs are provided to recreational facilities - to consider the design and development of gateway/entrance features at key locations in the NSA - to implement signage to NSA from main routes - to consider NSA within current review of signage strategy	NSA Officer, SNH, DGTB, DGC, RSPB, Access Forum	Н	S/M	RT/ Mp5
18	Seek to ensure adequate parking is provided at access points to popular walks	SNH, DGC, Access Forum, Land Managers, Communities	Н	Ongoing	RT/Oa2
19	Seek to identify an appropriate and distinct name for the NSA	Communities, NSA Officer, Business operators	Н	S	Rt/ Mp7
	Raising awareness and understanding				
20	Encourage development of specialist/theme holidays/activities that build on the qualities and distinctiveness of the area (tie in with niche markets identified by DGTB, and 'Making Tracks' nature based tourism scheme)	SFP, RSPB, SEDG, SNH, DGTB, Business Operators	Н	S/M	RT/Oa2 RT/Oa3 RT/Oa4 RT/Oa5
21	Encourage involvement of school parties and youth groups in outdoor activities within the NSA	FC, DGC (Youth Strategy), SFP, RSPB, Land Managers, Fishing assoc.	М	M/L	RT/Oa3
22	Continue development of annual programme of guided walks and events, to include heritage/archaeology/maritime themes within the NSA, involving local communities, landowners and farmers	DGC, SNH, NSA Officer, FE, SFP, HS NTS, RSPB, Land Managers, Communities	M	S	RT/Oa2

23	Promote the NSAs special qualities and landscape character through: - NSA guide/leaflet - exhibition material	SNH, DGC, DGTB, NSA Officer, RSPB	Н	S/M	RT/ Mp3 RT/ Mp5
	 Historic Land-use Assessment data dedicated interpretation centre (for all 3 NSAs in D&G) 				
	- West of Scotland Screen Commission				
	- Development of a NSA web site				
24	Raise awareness of Tourist Board advisory staff on the special landscape and nature conservation value of the NSA	SNH, RSPB, DGTB, HS, NSA Officer	Н	S	RT/ Mp2
25	Encourage uptake of Scottish Forestry Grants Scheme to enhance recreational value of existing woods	FC, PWO	М	Ongoing	RT/Ca1 W/Fw5
	Guidance				
26	Ensure design of new paths and tracks are in keeping with local character	FC, FE, PWO, SNH,DGC	Н	S	RT/ Mp4
27	Ensure future car parks are located sympathetically within the landscape, and that the design and signage reflects local distinctiveness	FC, FE, PWO, DGC	Н	Ongoing	RT/ Mp4
28	Encourage the conversion of traditional buildings for use as visitor facilities/tourist accommodation	HS	М	Ongoing	RT/ Mp4 RT/ Rd10
29	Develop a visitor's code of conduct (Keep it Special?) to raise awareness of sensitive habitats, agricultural operations, responsible dog control and behaviour, removal of litter etc.	FC, FE, SNH, RSPB, DGTB, Community Safety, Access Forum	М	Ongoing	RT/Oa1 S/P1 S/P2
30	Seek to ensure the design of golf courses is sympathetic to surrounding landscape, habitats and the cultural haritage	SNH, DGC, NSA Officer, Business Operators	L	L	RT/Oa6 Rt/ Mp4
	Policy and legislation				
31	Continue to implement Structure and Local Plan policies concerning caravan and chalet development	DGC	Н	Ongoing	RT/Rd2 RT/Rd4
32	Continue support for tourist development which accords with the Structure and Local Plan policy	DGC	Н	Ongoing	RT/ Mp4
33	Develop any NSA projects within the framework of the Tourism Strategy for D&G	SNH, DGC DGTB, SEDG	Н	Ongoing	RT/ Mp1

6.2 Implementation

- 6.2.1 The publication of this Management Strategy marks a new beginning in caring for the outstanding landscape of the National Scenic Area. Dumfries and Galloway Council and Scottish Natural Heritage have endorsed the Management Strategy, and it has been adopted as supplementary guidance to the Structure Plan and Finalised Local Plans. A wide range of organisations and individuals have expressed support for the Strategy and are committed to assisting in its implementation (see Appendix 5 for list of organisations involved in its preparation).
- 6.2.2 The implementation of the strategy requires the delivery of a wide range of actions relating to the many activities and features that occur in this landscape, and the opportunities they offer. Consequently numerous organisations and individuals are needed, each with particular knowledge, interests and concerns, to be involved in the implementation process.
- 6.2.3 It is vital to the success of the Management Strategy that those who live and work in the NSA continue to be involved and informed during its implementation. An ongoing process of participation, with local communities and land managers in particular, must be set in place to ensure the successful delivery of the Action Plans.
- 6.2.4 The Management Strategy aims to influence and guide existing funding mechanisms and potential partners, as well as to implement new actions. Some partners are already delivering actions, and other actions can be delivered through a modification of the way the partners work.
- 6.2.5 Where additional resources are required to deliver actions this can, in some cases, be met through a re-prioritisation of existing resources, where a refocusing of funds can support the objectives of the NSA.
- 6.2.6 New sources of funding will also need to be sought and SNH has highlighted to Government the strong case for additional funding from national sources, in recognition of the national interest in the management

- and safeguarding of NSAs. Additional sources of funding, such as the Lottery, will need to be actively pursued to secure the implementation of the Strategy.
- 6.2.7 SNH has proposed through their 'Advice to Government' that the local authority role for the NSA should be strengthened and enhanced, with local authorities fulfilling the following functions for the NSA at the local level:
- leader to champion the NSA and drive forward actions to ensure NSAs achieve their broad purpose;
- co-ordinator to provide a focus for actions and effort and ensure they are co-ordinated, in particular through the Management Strategy; and
- advocate to support and communicate locally the designation's purpose.
- 6.2.8 The development of the strategies has raised awareness and expectations for the NSA amongst local communities and it is important that this momentum is sustained. The pilot project partners, SNH and Dumfries and Galloway Council, have therefore recognised the benefit of a project officer post in some capacity in the years ahead. Such a post would enable the ongoing consultation and involvement process, the development and delivery of specific actions, the investigation and securing of funding, and to co-ordinate the implementation of Action Plans.
- 6.2.9 Working at the national level SNH will continue to ensure that adequate safeguards for all NSAs are provided through policy and practice, and by monitoring how individual NSAs are faring.
- 6.2.10 The development of the Management Strategy has been influenced by existing plans and initiatives (see Appendix 3). These links are vital, allowing action in the NSA to build on work already being undertaken. The aims and objectives set out for the East Stewartry Coast NSA will in turn inform the preparation and implementation of other plans and programmes of work.

Acronyms used	for potential partners involved in implementing actions
DGC	Dumfries and Galloway Council
DGTB	Dumfries and Galloway Tourist Board
DSFB	District Salmon Fisheries Board
FC	Forestry Commission
FE	Forest Enterprise
FWAG	Farming and Wildlife Advisory Group
GFT	Galloway Fisheries Trust
HS	Historic Scotland
LBAP Partners	Local Biodiversity Action Plan partners
NFUS	National Farmers Union of Scotland
NTS	The National Trust for Scotland
PWO	Private Woodland Owners
RCAHMS	Royal Commission on the Ancient and Historical Monuments of Scotland
RSPB	Royal Society for the Protection of Birds
SAC	Scottish Agricultural College
SCAPE	Scottish Coastal Archaeology and Palaeo-Environment
SE	Scottish Executive
SEERAD	Scottish Executive Environment and Rural Affairs Department
SEPA	Scottish Environment Protection Agency
SEDG	Scottish Enterprise Dumfries and Galloway
SFP	Solway Firth Partnership
SH	Solway Heritage
SLF	Scottish Landowners Federation
SNH	Scottish Natural Heritage
SSMA	Solway Shellfish Management Association
SW	Scottish Water
SWEAP	South West Environmental Action Project
SWT	Scottish Wildlife Trust

Glossary of terms		
CAP	Common Agricultural Policy	
CPS	Countryside Premium Scheme	
D&G	Dumfries and Galloway	
ESA	Environmentally Sensitive Area	
HLA	Historic Land-use Assessment	
LCA	Landscape Character Assessment	
NPPG	National Planning Policy Guideline	
NNR	National Nature Reserve	
NSA	National Scenic Area	
RBAP	Roadside Biodiversity Action Plan	
RSA	Regional Scenic Area	
RSS	Rural Stewardship Scheme	
SFGS	Scottish Forestry Grants Scheme	
SMR	Sites and Monuments Record	
SSSI	Site of Special Scientific Interest	
WGS	Woodland Grant Scheme	

APPENDIX 1

Extract from Scotland's Scenic Heritage
Countryside Commission for Scotland 1978

Dumfries & Galloway East Stewartry Coast Region

4,500 Hectares

Extent of Area

The area comprises Auchencairn Bay, Orchardton Bay, Rough Firth, Sandyhills Bay, the Mersehead Sands and their immediate hinterlands. The western margin is defined by the ridge running from Balcarry Point to the summit of Bengairn Hill (391m). From there the inland limits run through the summits of Screel Hill, Croach Hill, Blackbellie Hills, Barlochan Hill and Ramshaw Wood to cross the floodplain of the Urr north of Munches to the main road A710. The main road defines the limit southwards as far as Woodside, and then the summit of the ridge of Mark Hill and Shiel Hill behind the villages of Kippford and Rockcliffe. From Shiel Hill the inland limits follow a line connecting with the summits of Barclay Hill, Bainloch Hill and Redbank Hill where they take up the line of the District boundary to Mersehead Plantation and the shore.

Description

The wide tidal flats of Mersehead Sands occur at a point where the saltings of Preston Merse meet the fossil cliffs and raised beaches of the rocky Sandyhills coast. Sandyhills Bay with its dunes and enclosing woodland is separated from Mersehead Sands by the meandering intertidal stretch of the Southwick Water which adds visual interest to the wide expanse of sand. Inland the containing hills are part wooded and part moorland, and at Caulkerbush there is a diverse pattern of hedgerow trees, parkland and wooded hillside.

Westwards the hills become progressively more wooded in a way which strengthens the feeling of enclosure that they contribute to the inshore waters of Rough Firth, Orchardton Bay and Auchencairn Bay. Within the bays, divided by the wooded promontories of Almorness Point and Torr Point, lie Heston Island and Rough Island which strengthen the character of enclosed intimacy and shelter that these inlets exhibit. Around their shores the land use pattern of mixed farming and forestry and undulating relief underline this small scale intimacy of landscape, which contrasts well with the open character of the sand flats. The villages of Rockcliffe and Kippford add to the diversity of the scene, and elsewhere buildings tend to be of a traditional character which harmonises well with the nature of the landscape.

Other National Interests

The National Trust for Scotland owns Rough Island and land at Rockcliffe. The Forestry Commission owns scattered tracts of woodland at Kippford, South Glen, Auchencairn Moss, Dalbeattie Forest and Caulkerbush. There are sites of Special Scientific Interest at Auchencairn Bay and the Southerness Coast.



Boundary comments

During consultations much discussion was held and many comments received regarding the existing boundary line of the NSA. A summary of the suggested changes are detailed on the table below, with a commentary provided, and show the wide range of views held.

Changes suggested during consultation	Initial commentary
Extend boundary to the south west along the coast to include Rascarrel Bay, Rascarrel Moss and Auchencairn, rejoining existing boundary north of the village.	 Rascarrel Bay different from coast within NSA as shingle beach inclusion would add to the visual and aural diversity of NSA. Dramatic sea cliffs display very similar qualities to those within the NSA at Port O'Warren in NSA. Does not have large intertidal range but tidal movement reveals/conceals striking rock arches/tunnels of Brock's Holes. Importance of coast recognised for its range of habitats and seabird colonies. Very popular circular walk from Balcary to Rascarrel Bay – enjoyed for scenery and views.
Extend to Rascarrel Bay as above, rejoining the existing boundary at Bengairn.	 Auchencairn has been proposed as a Conservation Area. Village built into the hillside and has retained its integrity, adding to the quality of the landscape. Boundary currently runs along the first ridge line viewed from the coast. This low ridge does not provide the distinct containment of the higher hills to the north west.
Jengann.	 Peninsula is a gently undulating landscape of regular fields, providing contrast to the rugged hills and irregular coast, and provides important setting to Auchencairn Bay. As travel west the valued qualities of NSA gradually dissipate. Hill forts and ancient hill top settlements to west could provide containment eg. Bengairn, Suie Hill, Settlement at Nether Hazelfield.
Extend the boundary north west from Bengairn to include Ingleston Moor, Barlae Hill and Doach Woods, rejoining existing boundary just north of Ramshaw Wood.	Beyond the ridge line that forms the current boundary the scenic qualities change and do not exhibit the variety and complexity of the estuarine/coastal landscape.
 Many comments about the north east boundary were received, summarised as follows: extend boundary to east edge of Dalbeattie Forest. extend east into Dalbeattie Forest to include Cloak Hill, Smithland Hill and Barcloy Hill. Extend further east to the B793 and then B794 farm boundary rejoining at Sandyhills – some also suggested extending boundary width to include the northern entrance to Dalbeattie Forest. Extend east to B793 and then follow road to Caulkerbush. Extend north to include Clawberry Hill. 	 Boundary follows first inland ridge – low ridge does not provide visual containment that other parts of the boundary provides. The visually complex peninsula with gorsey knolls extends to the edge of Dalbeattie Forest. The irregular topography and scrub/wood pasture north of the A710 reinforce the sense of intimacy and enclosure valued within the NSA. Inclusion of Colvend Lochs would increase diversity. Extending boundary to Moyle Hill, Ironhash Hill and rejoining at Barcloy Hill would provide more discernable containment to bays. Dalbeattie Forest provides recreational and viewing opportunities for all abilities, and can visually absorb large numbers of people and cars without affecting the sense of peacefulness in surrounding landscape. Landscape to east of above ridge also very scenic but does not appear to display complexity and diversity of coastal landscape.

National Scenic Area

Link this NSA to the Nith Estuary NSA as the landscape perceived as being of equal quality and the small non designated strip of land is seen as 'puzzling'. Differing opinions as to whether Southerness should be included/excluded if the boundary realigned.	The landscape between the two NSAs does not have a significantly lower scenic value. Development at Southerness is largely hidden from immediate views.
Boundary seems arbitrary – there being no difference between this area and the whole of the Stewartry coastline.	 The size of the NSA should be such that the targeting of existing funding or the creation of new grants can be applied to practical management units. Consideration needs to be given as to whether the whole coastline exhibits the complexity and diversity exhibited within the NSA. Many of the issues raised are also applicable to the adjacent section of coastline. The Annex Report to the Dumfries and Galloway Landscape Assessment suggests the case for a Solway Coast NSA from west of Annan to Wigtown Bay.
Seaward boundary appears arbitrary.	 The existing boundary is drawn between identifiable points on the coast. There is no obvious or distinct change in the seascape at this boundary. Intertidal flats and seaward views contribute to the scenic quality of the NSA.

APPENDIX 3

How we are currently looking after the National Scenic Areas

• International policy

NSA are recognised internationally - they are listed as Category V on the IUCN World List of Protected Areas.

European policy

EC Habitats Directive- Natura 2000: Solway Firth European Marine Site Management Scheme Dec.2000

Environmental Impact Assessment Directive 1985 (as implemented through the Environmental Impact Assessment (Scotland) Regulations 1999)

Water Framework Directive 2000

National Policy

Currently the main means of providing care to the NSA is through the Town and Country Planning system. Normal planning controls are extended within the NSA through the removal of certain permitted development rights. SNH are required to be consulted on the following categories of development:

- Schemes of 5 or more houses/chalets unless identified in an adopted Local Plan
 - Sites for 5 or more mobile dwellings/ caravans
 - All non residential development of more than 0.5 hectares
 - All buildings or structures over 12 metres high (including agricultural and forestry developments)
 - Vehicle tracks except where they are part of an approved forestry scheme
 - All local highway authority roadworks outside present road boundaries costing more than £100,000.

Scottish ministers must be consulted where the council wish to permit development against the advice of SNH.

National Planning Policy Guidance, in particular:

NPPG 3 - Land for Housing

NPPG 5 – Archaeology and Planning

NPPG 11 – Sport, physical recreation and open space

NPPG 13 - Coastal Planning

NPPG 14 - Natural Heritage

NPPG 15 - Rural Development

NPPG 18 – Planning and the Historic Environment

NPPG 19 - Radio Communications

Planning Advice Notes, in particular:

PAN 36 - Siting and Design of New Housing in the Countryside

PAN 39 - Farm and Forestry Buildings

PAN 42 – Archaeology : The Planning Process and Scheduled Monument procedure

PAN 44 - Fitting new Development into the Countryside

PAN 60 - Planning for Natural Heritage

PAN 62 - Radio Telecommunications Forestry Act 1967 (as amended)

Local policy

Dumfries and Galloway Local Structure Plan

Contains specific policy (Policy E1)

- ' The siting and design of development should respect the special nature of the area. Development within, or which would have a significant impact on NSAs will only be permitted where it can be demonstrated that either:-
 - 1. the proposed development will not compromise the areas scenic and landscape character; or
 - 2. any significant adverse effects on the scenic interest and integrity of the area are clearly outweighed by social or economic benefits of national importance.'

The structure plan also contains policies on Landscape Character, Regional Scenic Areas, nature conservation, SSSIs, coastal development, conservation areas, listed buildings, historic gardens and designed landscapes, and archaeology.

National Scenic Area

Finalised Nithsdale and Stewartry Local Plans contain a policy (General Policy 41) relating to development within NSAs

'National Scenic areas have been so designated to reflect the outstanding importance of their natural beauty and scenery. It is essential that these qualities are not compromised by inappropriate or insensitive development, to protect the appearance of these areas and in recognition of the role they play in contributing to the quality of life and to the local economy such as tourism.'

Local initiatives

Many documents, plans and strategies influencing aspects of the East StewartryCoast NSA – some statutory – including:

D&G Landscape Assessment

Solway Firth Strategy

Local Biodiversity Action Plan

D&G Countryside Access Strategy

Landscape design guidance for woodlands and forestry in D&G

Galloway Forest District Strategic Plan

Forest Design Plans

Private sector Forest Plans

Consultation Agreement between Forestry Commission and D&GC

Dumfries and Galloway Tourism Strategy

Natural Heritage Futures Prospectus :The Western Southern Uplands and Inner Solway

Natural Heritage Futures Prospectus: The

Wigtown Machars and Outer Solway

Mersehead RSPB Reserve Management Plan

SSSI Site Management statements

Appendix 4

Sites, areas and monuments identified for their particular interest

Nature Conservation designations

• Proposed Special Area of Conservation

Candidate Special Protection Area

Ramsar Site

SSSI

Upper Solway Flats and Marshes

• Candidate Special Area of Conservation

SSSI

Port O'Warren

Abbey Burn Foot to Balcary Point

Auchencairn and Orchardton Bays

Nature reserves

Southwick Coast (Scottish Wildlife Trust)

Mersehead RSPB Reserve

Local wildlife sites

Clifton Farm

Castlehill Point

Almorness

Scheduled Ancient Monuments

Orchardton Tower (managed by Historic Scotland)

Nethertown Cottages Fort

Mote of Mark, fort

Castlehill Point

Hestan Island, Manor House

Southwick Church

Seaside, fort (on boundary)

Gardens & Designed Landscapes

(Listed in national Inventory of Gardens and Designed Landscapes in Scotland)

Barnhourie Mill

Gardens and Designed Landscapes

Non –Inventory Gardens and Designed Landscapes Sites identified by Garden History Society include:

Munches

Orchardton House

Baron's Craig

Nutwood

Auchencairn House

Roughills

Southwick House

Appendix 5

Consultees

Communities

- Auchencairn Community Council
- Auchencairn Initiative
- Colvend and Southwick Community Council
- Dalbeattie Community Council
- Dalbeattie Community Initiative
- Kippford Association

Elected representatives

Council Elected Members

Land Management

- Dalbeattie Forest Community Partnership
- Forestry Commission SW Scotland Conservancy
- Forest Enterprise
- Farming and Wildlife Advisory Group
- Galloway Fisheries Trust
- · National Farmers Union of Scotland
- Scottish Executive Environment and Rural Affairs Department
- Scottish Landowners Federation
- Solway Shellfish Hand Gatherers Association
- Urr District Salmon Fisheries Board
- Urr Navigation Trust

Natural and Cultural Heritage

- · Architectural Heritage Society of Scotland
- Association for the Protection of Rural Scotland
- Dumfries and Galloway Natural History and Antiquarians
- Galloway Preservation Society
- Historic Scotland
- LINK
- Royal Commission on the Ancient and Historical Monuments of Scotland
- · Royal Fine Art Commission
- Royal Society for the Protection of Birds
- Scottish Civic Trust

- Scottish Environment Protection Agency
- · Solway Firth Partnership
- · Solway Heritage
- The National Trust for Scotland

Recreation

- Dumfries and Galloway Tourist Board
- · Galloway Cycling Group
- Locharbriggs Social Club (sea angling section)
- · Mountaineering Council Scotland
- ScotWays (Scottish Rights of Way and Access Society)

Others

- All individuals that attended the workshops and land managers meetings
- Scottish Enterprise Dumfries and Galloway
- Scottish Executive
- Stewartry Coalition for the Disabled

Photography

R & B Mearns

Mike Bolam Photography

Solway Firth Partnership

Dumfries and Galloway Council

Keith Kirk

Peter Norman

Dumfries and Galloway Tourist Board